#### MINUTES OF THE ASHTON COAL COMMUNITY CONSULTATIVE COMMITTEE MEETING 74<sup>th</sup> MEETING Thursday 29<sup>th</sup> February 2024 ACOL Administration Office, Glennies Creek Road, CAMBERWELL

#### Attendees

Margaret MacDonald-Hill	(MMH) Chairperson		
John McInerney	(JM) Community Representative		
Debbie Richards	(DR) Community Representative		
Clr. Godfrey Adamthwaite	(GA) Singleton Council (SC)		
Michael Bestic	(MB) Community Representative		
Michael Bartlett	(MBa) Company Rep (Operations Manager)		
Justin Peterkin	(JP) Company Rep (Mining Engineering Manager)		
Phillip Brown	(PB) Company Rep (Environment & Community Superintendent)		
Cameron Eckersley	(CE) Company Rep (Environment & Community Coordinator)		
Travis Edwards	(TE) Company Rep (Acting Environment and Community Coordinator)		

#### 1. Opening and Welcome

The Chairperson opened the meeting at 1:15 pm.

PB introduced MBa and JP to the Ashton CCC members.

#### 2. Apologies

Nil

3. Declaration of Pecuniary Interest by Community Representatives No change to Committee Members' pecuniary interests previously declared.

#### 4. Minutes from the Previous Meeting

Minutes from the meeting held 26<sup>th</sup> October 2023, were accepted as a true and accurate record. Moved: John McInerney Seconded: Michael Bestic

#### 5. Business Arising from Previous Minutes

a. Camberwell Demolition timetable Refer to presentation PB advised that three properties were scheduled for demolition in 2024. One property was to be demolished in the first half of the year and the remaining two in the second half.

#### 6. Correspondence

- a. 23/11/23 emails CE/MMH to CCC Bi-annual fauna monitoring
- b. 24/11/23 emails CE/MMH to CCC postponement of fauna monitoring
- c. 12/01/24 email PB to CCC notice of fauna monitoring
- d. 15/01/24 email MMH to DPE Chair's Annual Report

#### 7. Company Reports and Overview of Activities

#### 7.1 Ashton Operations Update

Refer to presentation

MBa gave an update advising that Ashton recommenced longwall production on  $2^{nd}$  January 2024. JM asked about the status of the water within the mine. MBa discussed the current status of the water and advised that dewatering infrastructure had been improved with the introduction of Borehole 8.

#### 7.2 Monitoring and Environmental Performance

Refer to environmental monitoring handout.

#### 7.3 Community Complaints and response to complaints

Refer to presentation

#### 7.4 Environmental Update

Refer to presentation

PB advised that a creek geomorphology assessment had been completed along the Bowmans Creek diversion by Dr Chris Gippel. PB explained that a final report was yet to be provided however initial feedback was very positive.

#### 7.5 Camberwell Update

Refer to the presentation.

#### 8. Community Representative questions/comments

*JM* asked if the South East Open Cut project was "dead". PB explained that the approval for the project had lapsed.

DR asked about the outcomes of the recent bushfires at Ashton and additional prevention measures. PB explained that progress was slowly being made to reinstate the damaged equipment at Ashton and advised that ongoing slashing was being undertaken. PB noted that a fire trailer was available for use in Camberwell if required.

JM asked about the fencing in Camberwell adjacent to the Church. PB stated that the fencing was yet to be fixed.

DR asked about the weed management across Camberwell. PB advised that a noxious weed program had been developed for 2024 to manage weeds including Green Cestrum.

#### 9. General Business

CE advised the Committee that he was leaving Ashton on 1<sup>st</sup> March, 2024. The Chairperson extended the Committee's thanks to CE for his assistance with the Committee during his time at Ashton and wished him all the best for the future.

#### 10. Proposed remainder 2024 Meeting Schedule

Next CCC meeting: 1:00 pm, 25 July 2024 Remainder: 31 October 2024.

MEETING CLOSED at 1:37 pm



Community Consultative Committee 29<sup>th</sup> February 2024

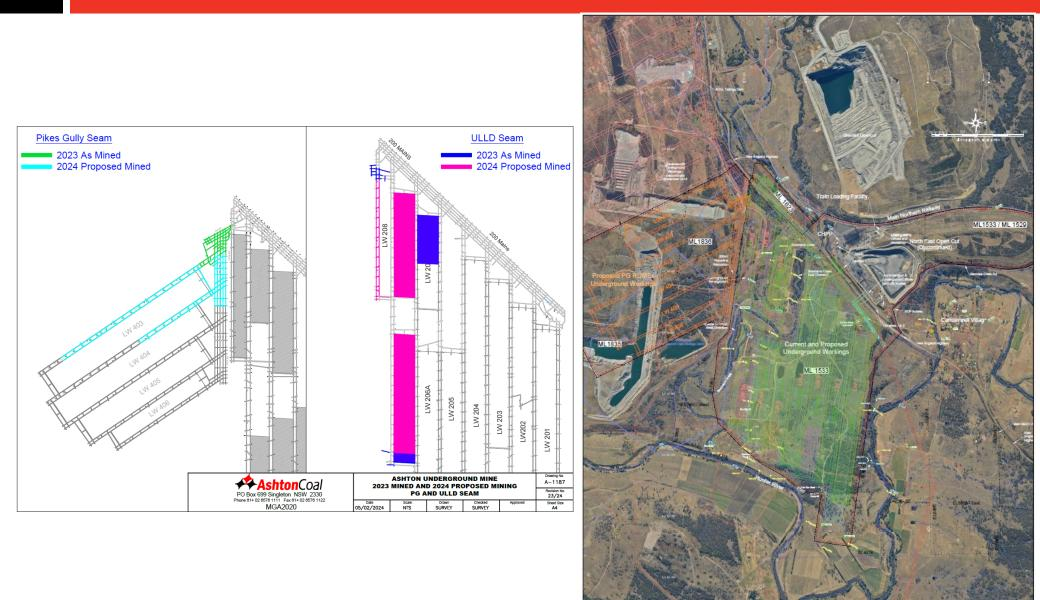


## a.Camberwell Demolition timetable

### Ashton Mine Statistics 2023 & 2024 (YTD)

Ashton Coal Key Statistics					
	2023 Budget (31.12.2023)	2023 Actual (31.12.2023)	2024 Budget (YTD)	2024 Actual (YTD)	
ROM (Mt)	2.4	0.7	0.1	0.2	
Product Coal (Mt)	1.1	0.4	0.1	0.1	
Total Coal Sales (Mt)	1.1	0.6	0.1	0.1	
Total Recordable Injuries (TRI)	10	10	10	2	
Total Employees (FTE)	327.6	273.8	327.6	263	
Complaints	0	0	0	0	
Environmental Incidents	0	0	0	0	

### **Current Mining Plan**



Pikes Gally Seam Workings
ULD Seam Workings

Police ter Straten Non 220

### **Environment Monitoring Data**

• Refer to monitoring data attachment.

### **Complaints and Incidents**

- There have been no community complaints since the last meeting.
- Nil environmental incidents YTD.

### **Environmental Update**

- Monthly noise monitoring undertaken. No issues identified.
- Ancillary approvals progressing (Extraction Plan, Management Plans etc).
- Bi-annual Fauna monitoring completed in January.
- Threatened species observed during surveys were:
  - grey-crowned babblers (Pomatostomus temporalis temporalis)
  - brush-tailed phascogales (Phascogale tapoatafa)
  - Latham's snipe (Gallinago hardwickii)
  - masked owl (Tyto novaehollandiae)



Eastern bearded dragon



Brush-tailed phascogale



Common brush-tail possum

### Environmental Update (cont.)

- Creek geomorphology assessment completed along Bowmans Creek Diversion to assess how the diversion works are performing. Waiting on final report from Dr Chris Gippel.
- EPL Annual Return submitted.
- Annual Review reporting is being compiled and is due for submission end of March.

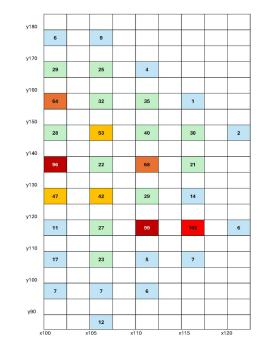
### Environmental Update (cont.)

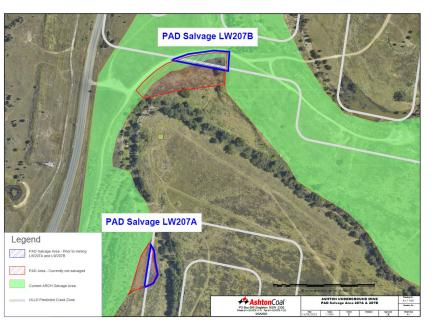
### LW207A Salvage – AHIMS Site 37-3-0496

- Aboriginal archaeological salvage excavations have commenced at recorded Aboriginal archaeological site #37-3-0496. Site is located on an elevated terrace above Bowmans Creek and comprises of Aboriginal stone artefacts located within the subsurface soil deposits.
- A grid was place across the area to be impacted by subsidence and a series of 1m x 1m archaeological test probes excavated to determine the densities of artefacts and where an open area excavation may be required.
- Works undertaken with the ACOL Registered Aboriginal Party groups.









### **Camberwell update**

- 33 Residential Tenancy Agreements
- 11 Dwellings in Asset Maintenance Program
- 16 Vacant residential lots
- 2 Commercial agreements
- 10 rural areas occupied

# **Any Questions?**