A shon Coal

South East Open Cut Project

Modification to the Existing ACP Consent

Environmental Assessment Report

Volume 2

November 2009

Volume 2 List of Plans

Volume 2 Plan Number	Title	Volume 1 Figure Number
Plan 1	Location of the Ashton Coal Project and South East Open Cut	Figure 1.1
Plan 2	Landownership of the South East Open Cut area	Figure 1.2
Plan 3	Landownership of the Camberwell Village	Figure 1.3
Plan 4	Proposed SEOC general arrangement	Figure 4.1
Plan 5	Existing Ashton Coal Project and Proposed SEOC, General Arrangement and Topography	Figure 4.2
Plan 6	Mining Tenements	Figure 4.3
Plan 7	Cross sections of the SEOC illustrating relevant stratigraphy	Figure 4.4
Plan 8	The existing Ashton Coal Project general arrangement	Figure 4.5
Plan 9	Proposed mining progression plan for Year 1 of the SEOC	Figure 4.6
Plan 10	Proposed mining progression plan for Year 3 of the SEOC	Figure 4.7
Plan 11	Proposed mining progression plan for Year 5 of the SEOC	Figure 4.8
Plan 12	Proposed mining progression plan for Year 7 of the SEOC	Figure 4.9
Plan 13	Proposed mining progression plan for Year 9 of the SEOC tailings deposition	Figure 4.10
Plan 14	Proposed final landform, after tailings storage is capped Year 18, approximately 2028	Figure 4.11
Plan 15	Conceptual cross section of proposed levee.	Figure 4.12
Plan 16	Cross sections of the proposed SEOC environmental bund and out of pit emplacement.	Figure 4.13
Plan 17	Proposed office and workshop area facilities layout	Figure 4.14
Plan 18	Cross sections of the proposed office and workshop facilities	Figure 4.15
Plan 19	Proposed ROM Coal Facility	Figure 4.16
Plan 20	Cross sections of the proposed ROM Coal Facility	Figure 4.17
Plan 21	Conceptual design sections and elevations of key aspects of the conveyor network	Figure 4.18
Plan 22	Existing and proposed electrical and utility easement options	Figure 4.19
Plan 23	Local roads, commons and road closures	Figure 4.20
INTEXT	Anticipated Project Construction Schedule (from Figure 4.22)	Figure 4.21
Plan 24	Anticipated Project Development Schedule	Figure 4.22
Plan 25	The existing ACOL monitoring network for meteorology, air and noise.	Figure 5.1
Plan 26	Land use zoning and dwellings surrounding the SEOC Project.	Figure 5.2
Plan 27	The SEOC project area overlain on an aerial photograph taken in 1958.	Figure 5.3
Plan 28	Year 1 - Predicted cumulative annual average PM10 emissions.	Figure 5.4
Plan 29	Year 3 - Predicted cumulative annual average PM10 emissions.	Figure 5.5
Plan 30	Year 5 - Predicted cumulative annual average PM10 emissions.	Figure 5.6
Plan 31	Year 7 - Predicted cumulative annual average PM10 emissions.	Figure 5.7
Plan 32	Year 1 - Predicted Noise Contours - LAeq(15 minute) - West-South-West	Figure 5.8
Plan 33	Year 3 - Predicted Noise Contours - LAeq(15 minute) - West-South-West	Figure 5.9
Plan 34	Year 5 - Predicted Noise Contours - LAeq(15 minute) - Inversion	Figure 5.10
Plan 35	Year 7 - Predicted Noise Contours - LAeq(15 minute) - Inversion	Figure 5.11
Plan 36	Exploration drilling and investigation locations.	Figure 5.12



VOLUME 2

Plan Number	Title	Figure Number
Plan 37	Groundwater and Surface Water Monitoring Sites.	Figure 5.13
Plan 38	Groundwater levels in the alluvium/ colluvium in November 2008.	Figure 5.14
Plan 39	Glennies Creek Alluvium/ Colluvium Groundwater Salinity Contours.	Figure 5.15
Plan 40	Predicted mine inflow rates.	Figure 5.16
Plan 41	Predicted drawdowns in the Upper Lower Liddell seam in Year 7 at the completion of mining.	Figure 5.17
Plan 42	Predicted drawdowns in the Upper Lower Liddell seam 100 years after mining ceases.	Figure 5.18
Plan 43	Predicted drawdowns in the Hebden seam in Year 7 at the completion of mining.	Figure 5.19
Plan 44	Predicted drawdowns in the Hebden seam, 100 years after mining ceases.	Figure 5.20
Plan 45	Predicted drawdown impacts in the alluvium /colluvium at Year 7.	Figure 5.21
Plan 46	Base flow impacts to Glennies Creek.	Figure 5.22
Plan 47	Local unnamed tributaries, surface water and aquatic sites in the SEOC Project Area.	Figure 5.23
Plan 48	Water management system for the Ashton Coal Project, including the SEOC.	Figure 5.24
Plan 49	Conceptual water management plan for Year 1 of the SEOC.	Figure 5.25
Plan 50	Conceptual water management plan for Year 3 of the SEOC.	Figure 5.26
Plan 51	Conceptual water management plan for Year 5 of the SEOC.	Figure 5.27
Plan 52	Conceptual water management plan for Year 7 of the SEOC.	Figure 5.28
Plan 53	Conceptual water management plan for Year 9 of the SEOC.	Figure 5.29
Plan 54	Conceptual water management plan for Year 18 of the SEOC.	Figure 5.30
Plan 55	Conceptual cross section of the reconstructed Tributary 4.	Figure 5.31
Plan 56	Predicted 5, 20 and 100year ARI flood events and flood storage loss from the SEOC Project.	Figure 5.32
Plan 57	Conceptual model of geomorphic processes for Glennies Creek adjacent to the SEOC.	Figure 5.33
Plan 58	Soil type boundaries of the South East Open Cut project area.	Figure 5.34
Plan 59	Land capability and agricultural suitability of the South East Open Cut project area.	Figure 5.35
Plan 60	Vegetation communities of the SEOC Project Area.	Figure 5.36
Plan 61	Threatened species and hollow bearing trees within the SEOC area.	Figure 5.37
Plan 62	Location of selected viewpoints for the visual impact assessment.	Figure 5.38
INTEXT	Degree of visual impact during the daytime from the SEOC.	Figure 5.39
INTEXT	Degree of visual impact during the night from the SEOC.	Figure 5.40
Plan 63	Results of the Aboriginal survey and the overall site significance.	Figure 5.41
Plan 64	Identified European heritage sites of low, moderate or high local significance.	Figure 5.42
Plan 65	Conceptual design for the proposed primary SEOC access intersection with the New England Highway.	Figure 5.43
INTEXT	Average annual rate of population change, 1996-2006.	Figure 5.44
INTEXT	Broad industry structure of the workforce area and State, 2006 Proportion of total employment	Figure 5.45
INTEXT	Detailed industry breakdown of the workforce area, 1996 and 2006 Proportion of total employment.	Figure 5.46
INTEXT	Consumer confidence in the Hunter Region economy, 2006-2009 +1+Most Optimistic; - 1+Most pessimistic.	Figure 5.47
INTEXT	Business confidence in the Hunter Region economy, 2006-2009 +1+Most optimistic; -1+Most Pessimistic.	Figure 5.48

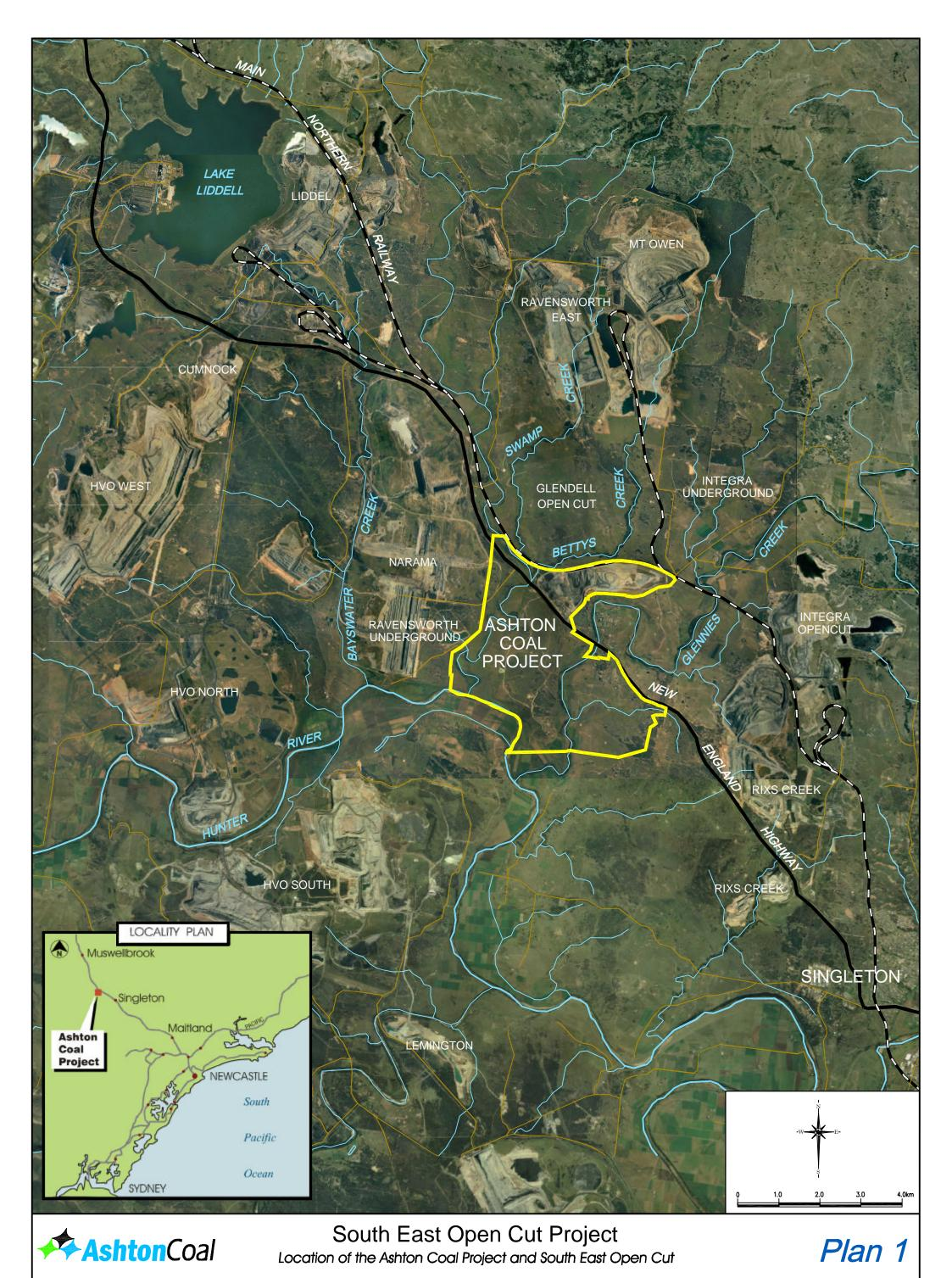
VOLUME 2



Plan Number	Title	Figure Number
INTEXT	Results of survey on the SEOC Project from all 31 participants.	Figure 5.49
INTEXT	Results of survey on the SEOC Project from the nine (9) participants that reside within Camberwell.	Figure 5.50
INTEXT	Results of survey on the SEOC Project from the five (5) participants that reside within Camberwell and are not employees of ACOL.	Figure 5.51
Plan 66	Concept plan for the enhancement of Camberwell Village.	Figure 5.52
Plan 67	Concept plan for development of a park area in the Camberwell Village.	Figure 5.53
Plan 68	Receptors predicted to be impacted by the SEOC Project and Integra Open Cut Extension, refer to Table 5.60 for details.	Figure 5.54
Plan 69	Conceptual final land use and offset strategy proposed for the SEOC Project Area.	Figure 5.55
Plan 70	Connectivity corridors in the wider landscape incorporating the SEOC Project.	Figure 5.56
INTEXT	The SEOC Project final landform (~2028) in the context of the 2020 connectivity snapshot from the 1999 Synoptic Plan.	Figure 5.57
INTEXT	Open Cut configuration alternatives.	Figure 7.1
INTEXT	Out of pit emplacement and facility alternatives.	Figure 7.2
INTEXT	Out of pit emplacement and facility alternatives.	Figure 7.3
INTEXT	Early concepts on the mine design and landform.	Figure 7.4

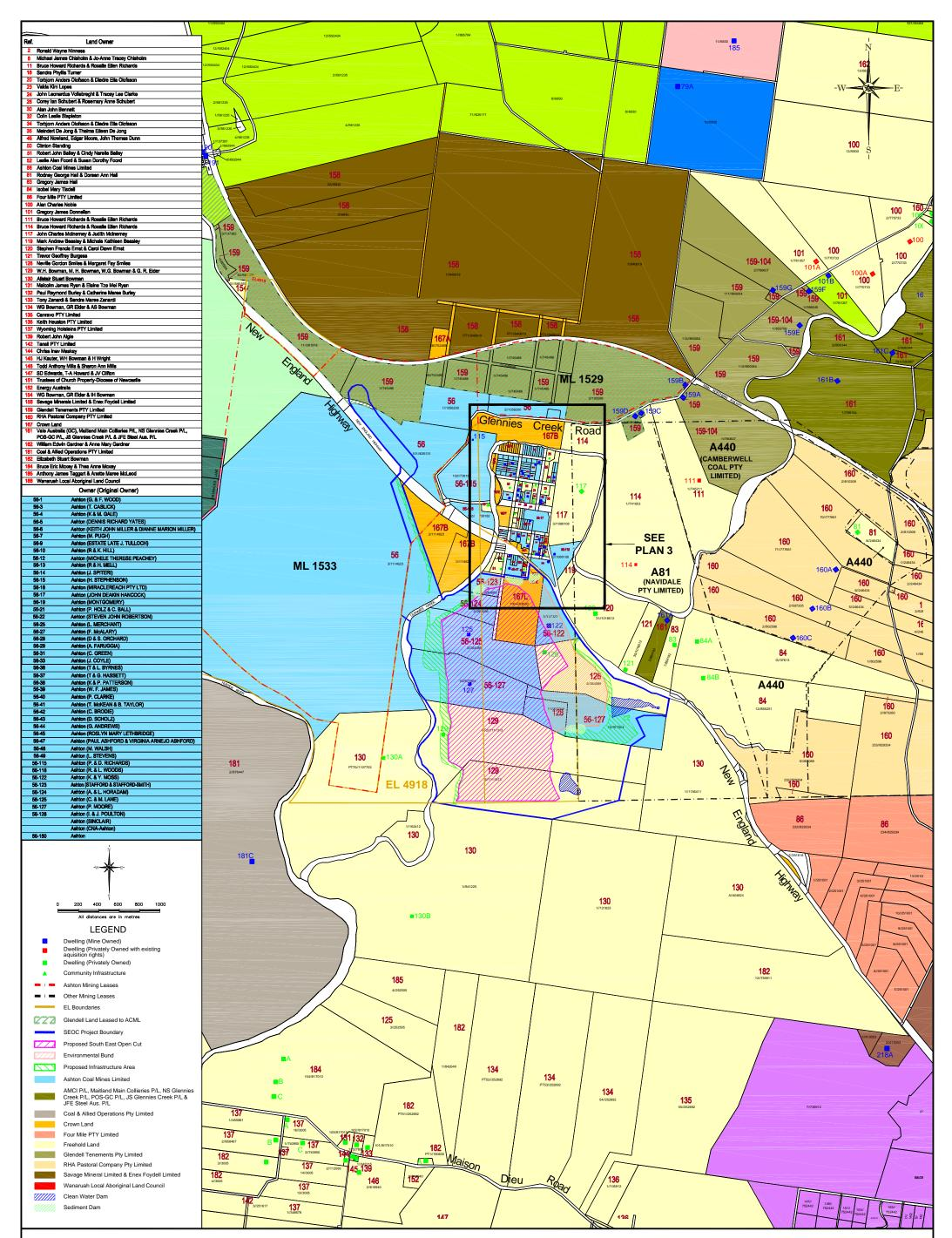


VOLUME 2



Prepared by Pegasus Technical

CAD FILE: 05006D.dwg



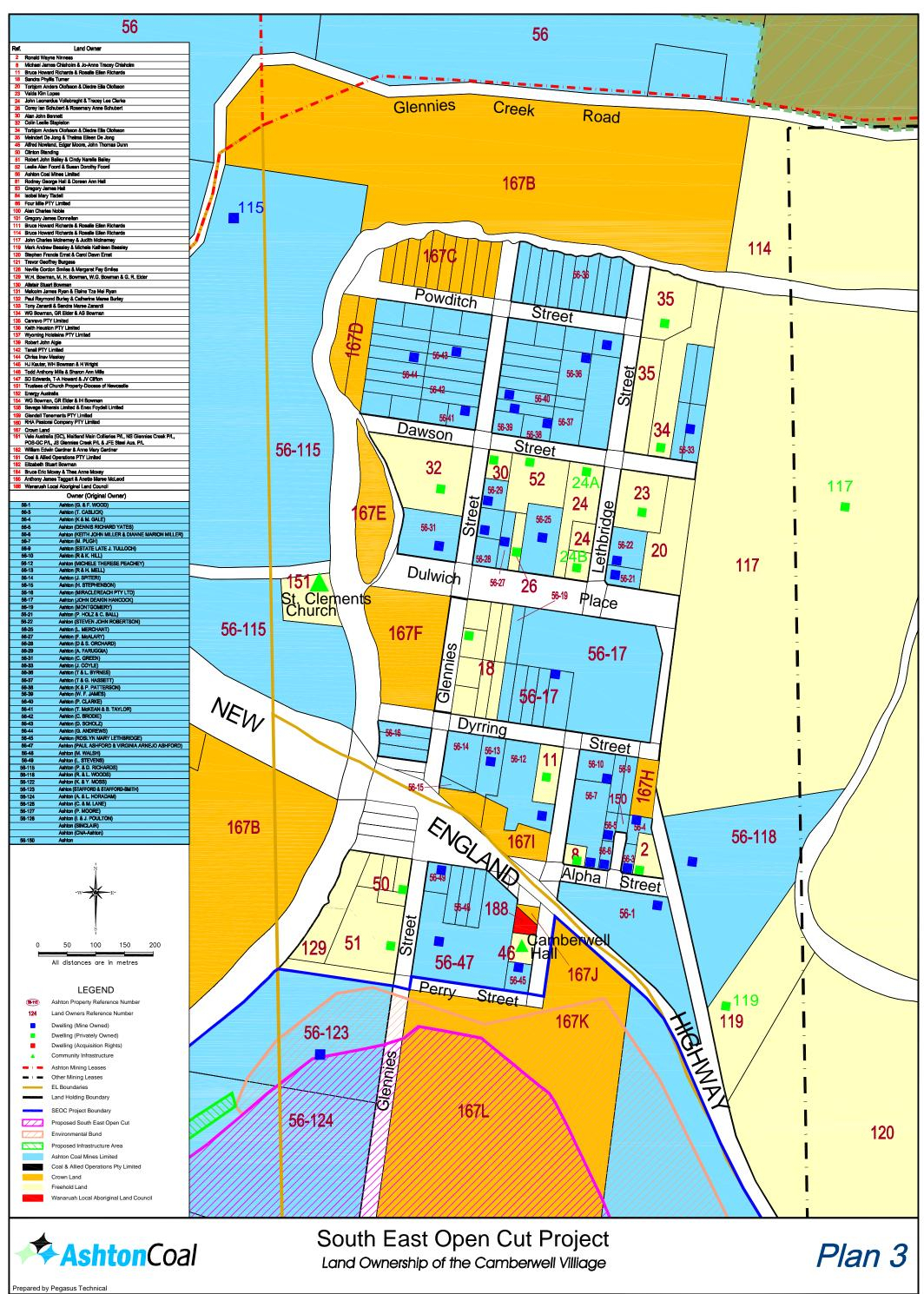


Land Ownership of the South East Open Cut area

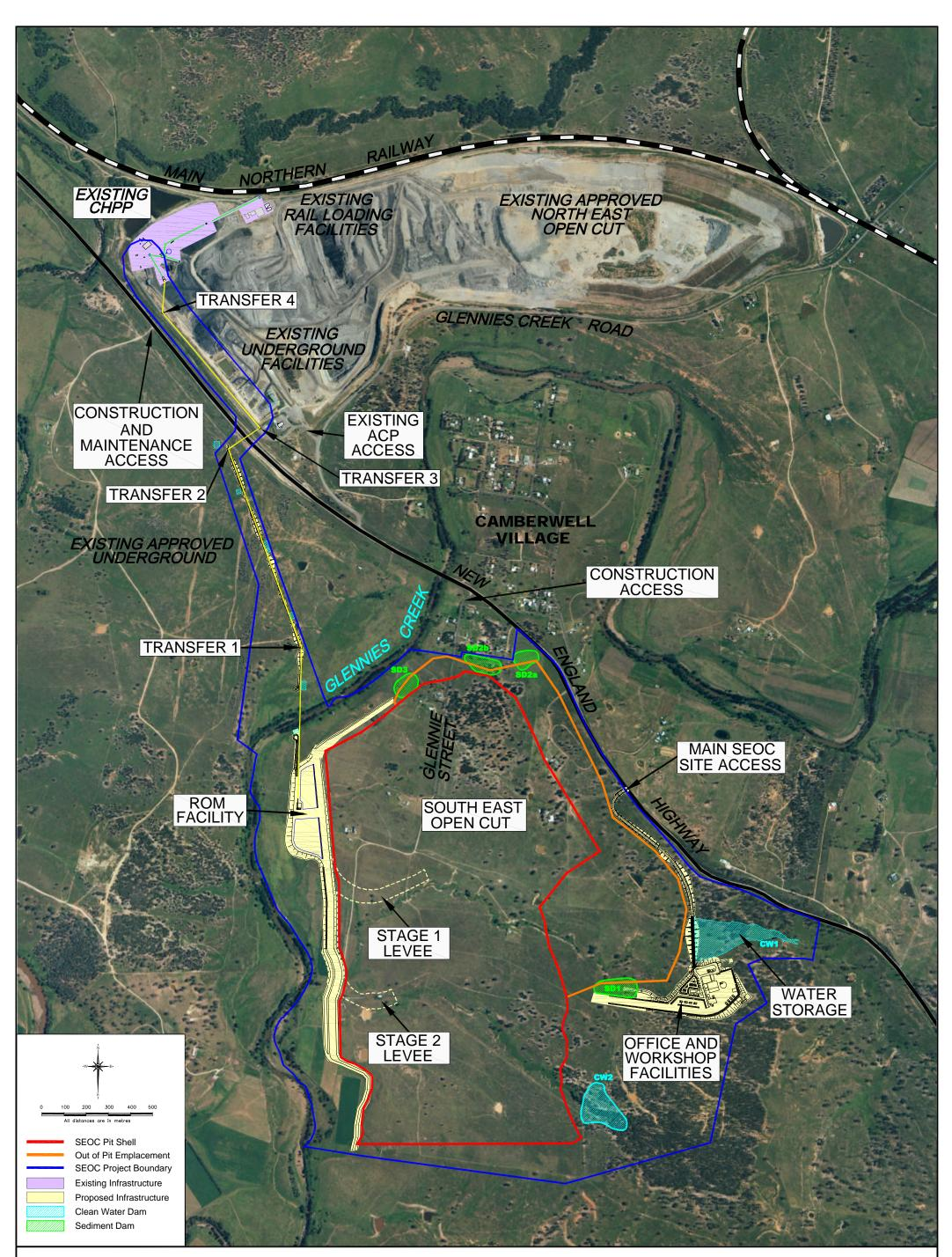
Plan 2

Prepared by Pegasus Technica

CAD FILE: 05007E.dwg



CAD FILE: 05008F.dwg



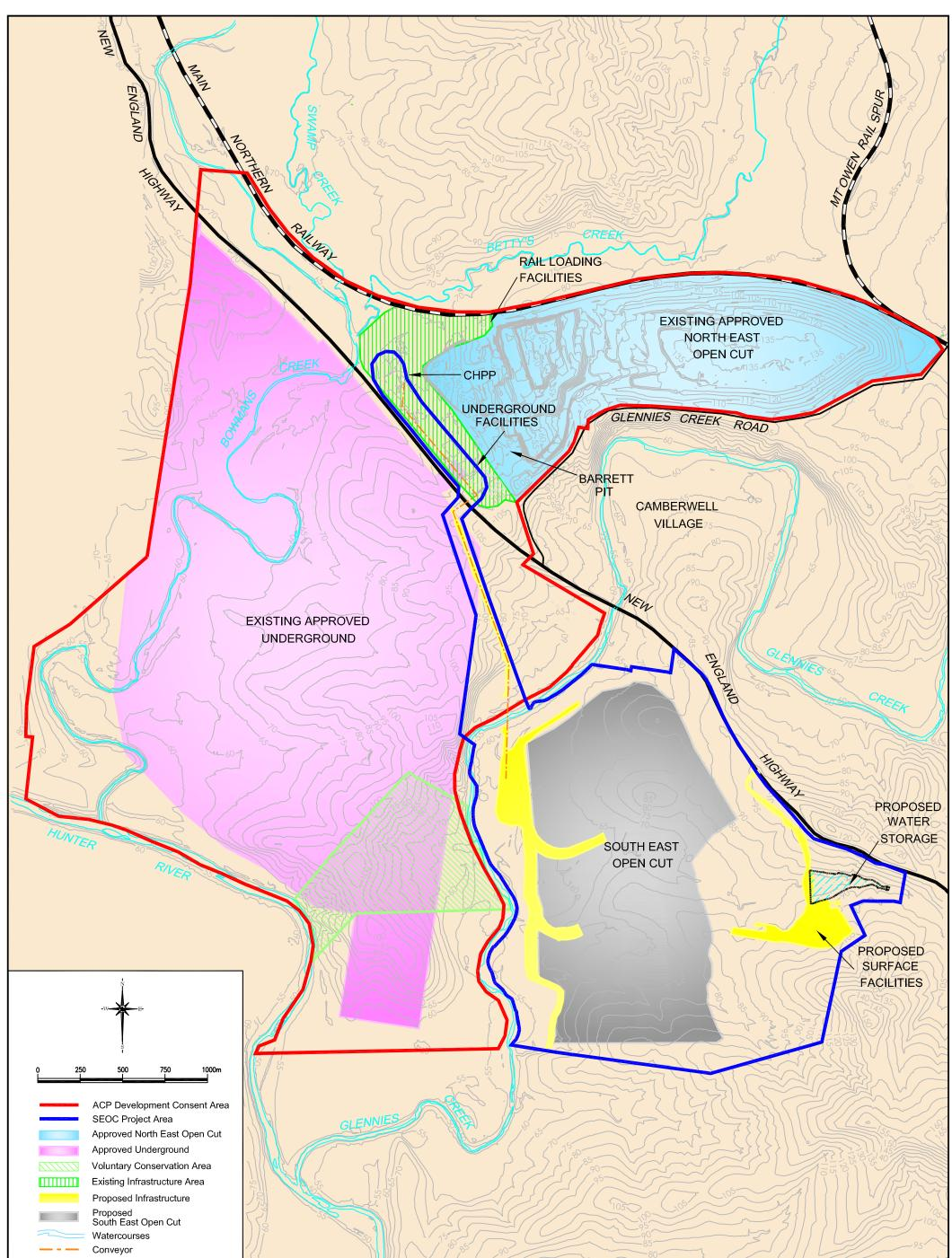


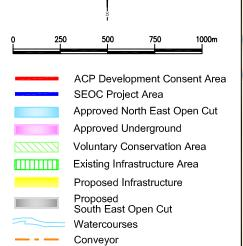
South East Open Cut Project Proposed SEOC General Arrangement

Plan 4

Prepared by Pegasus Technical

CAD FILE: 05009C.dwg



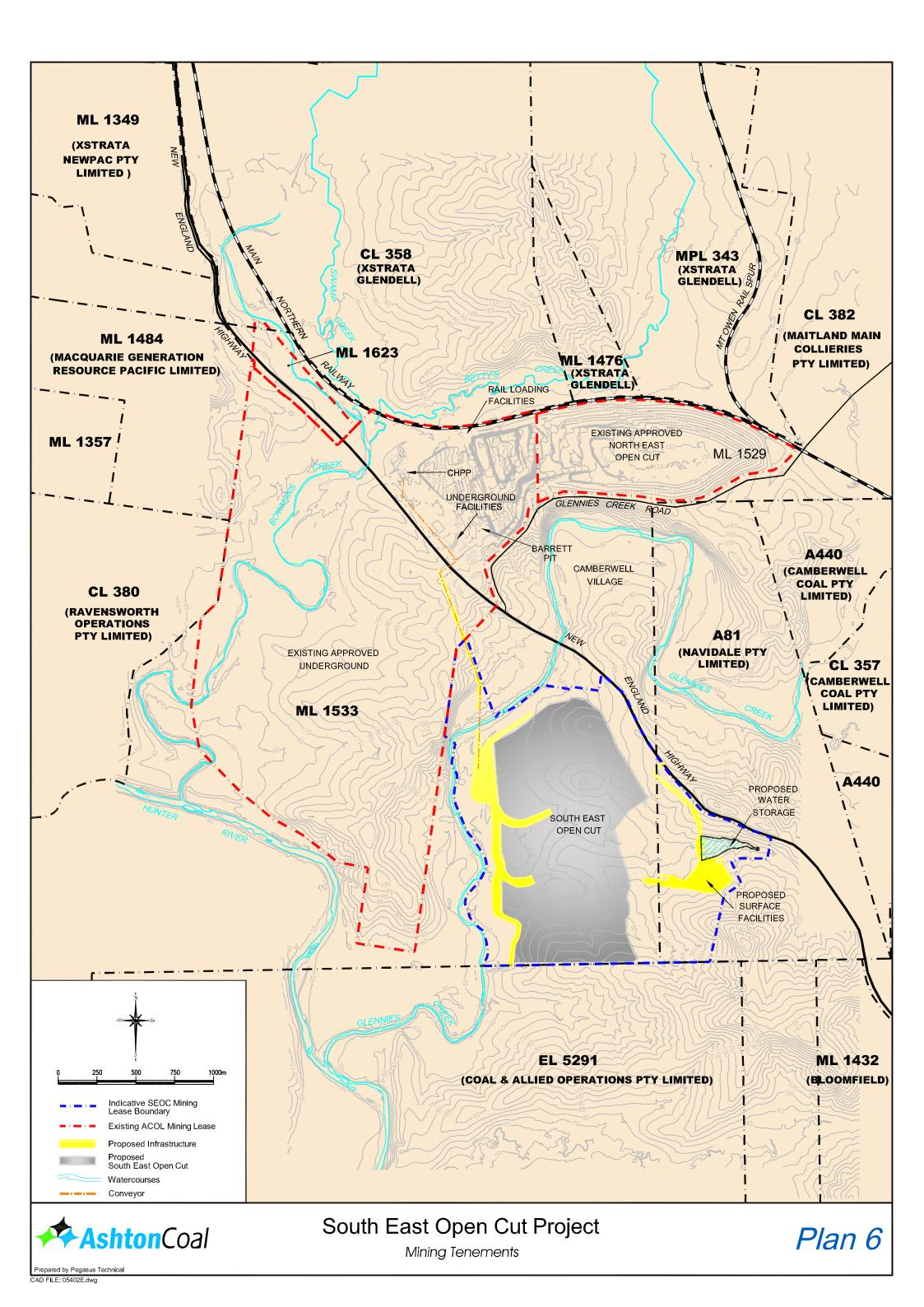


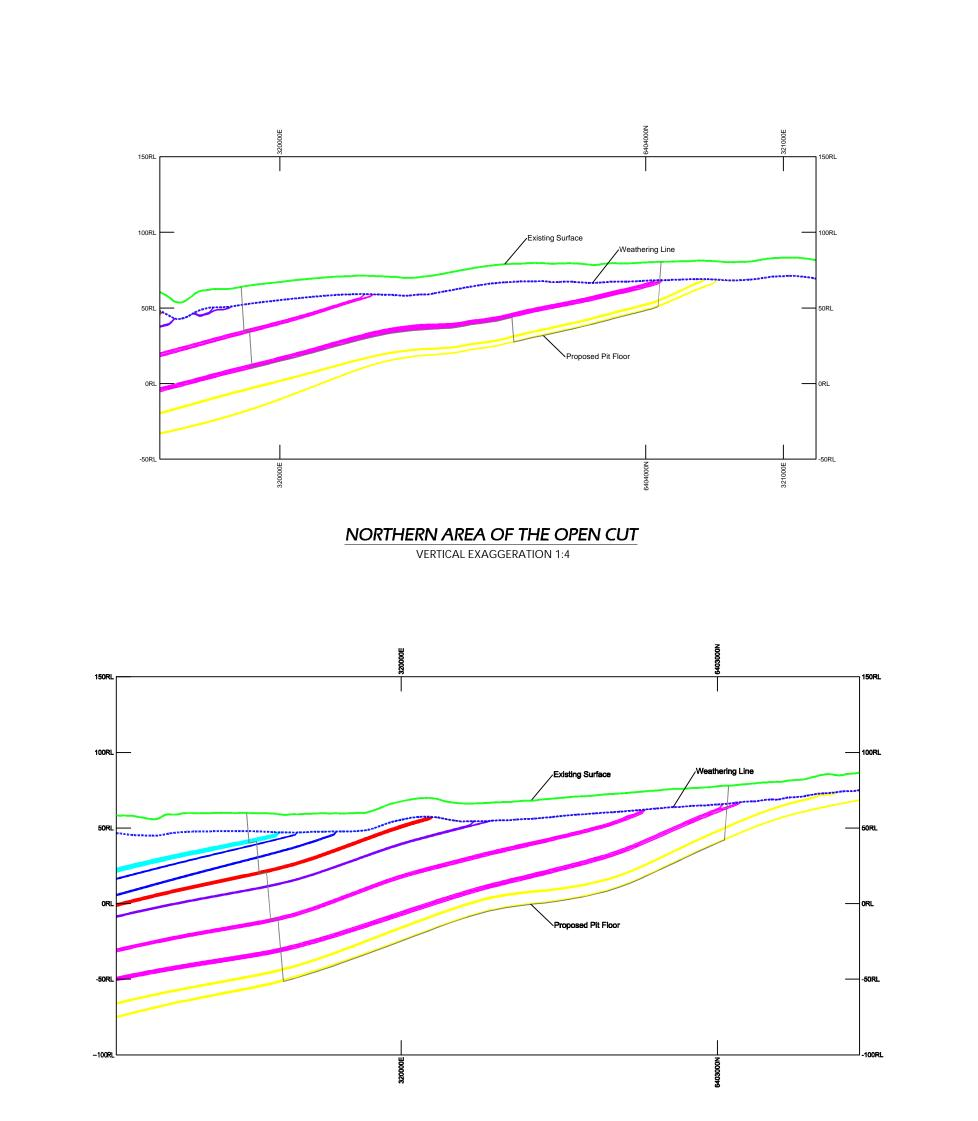


Existing Ashton Coal Project and Proposed SEOC General Arrangement and Topography




Prepared by Pegasus Technical CAD FILE: 05401D.dwg

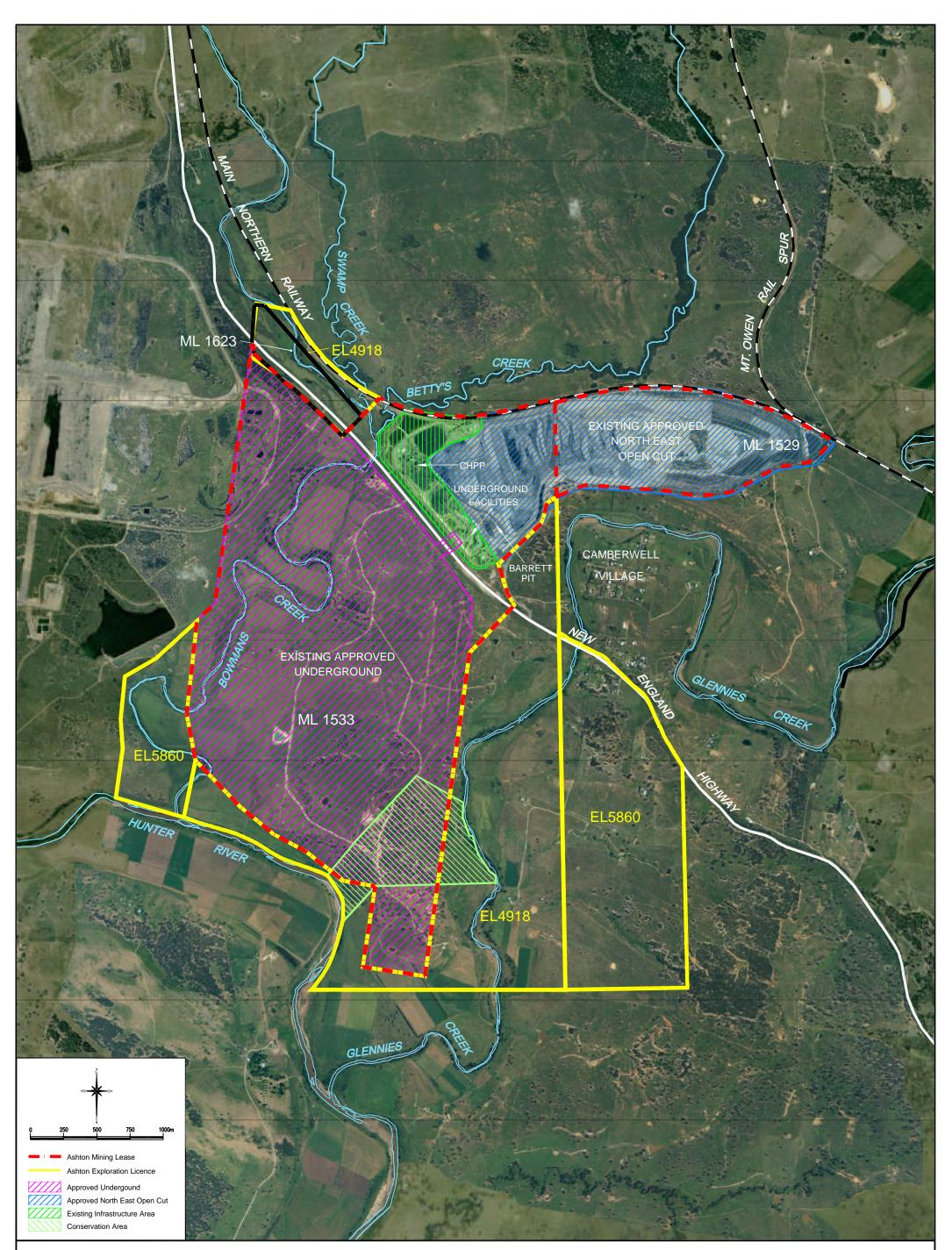






VERTICAL EXAGGERATION 1:4





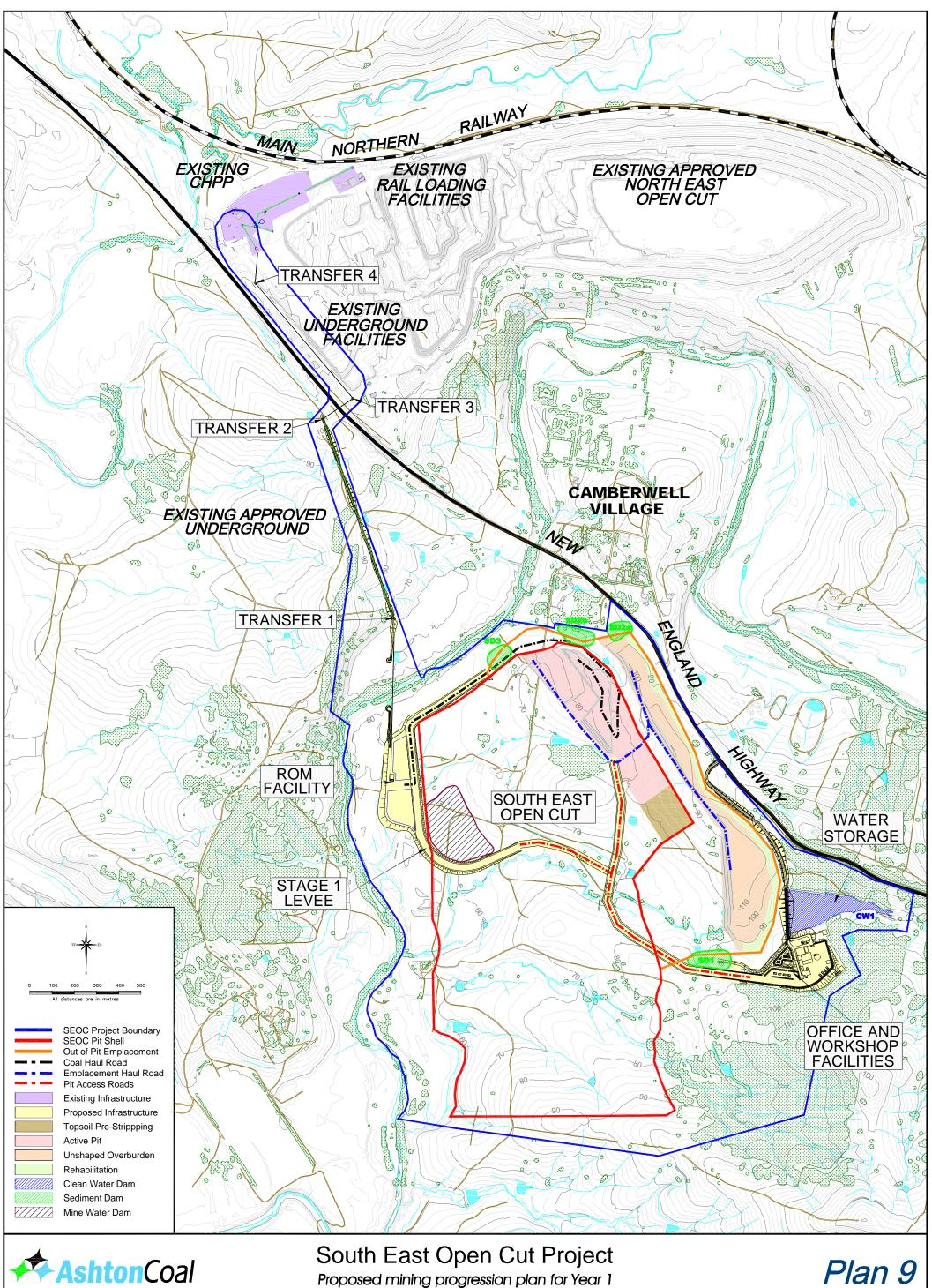


South East Open Cut Project Existing Ashton Coal Project General Arrangement

Plan 8

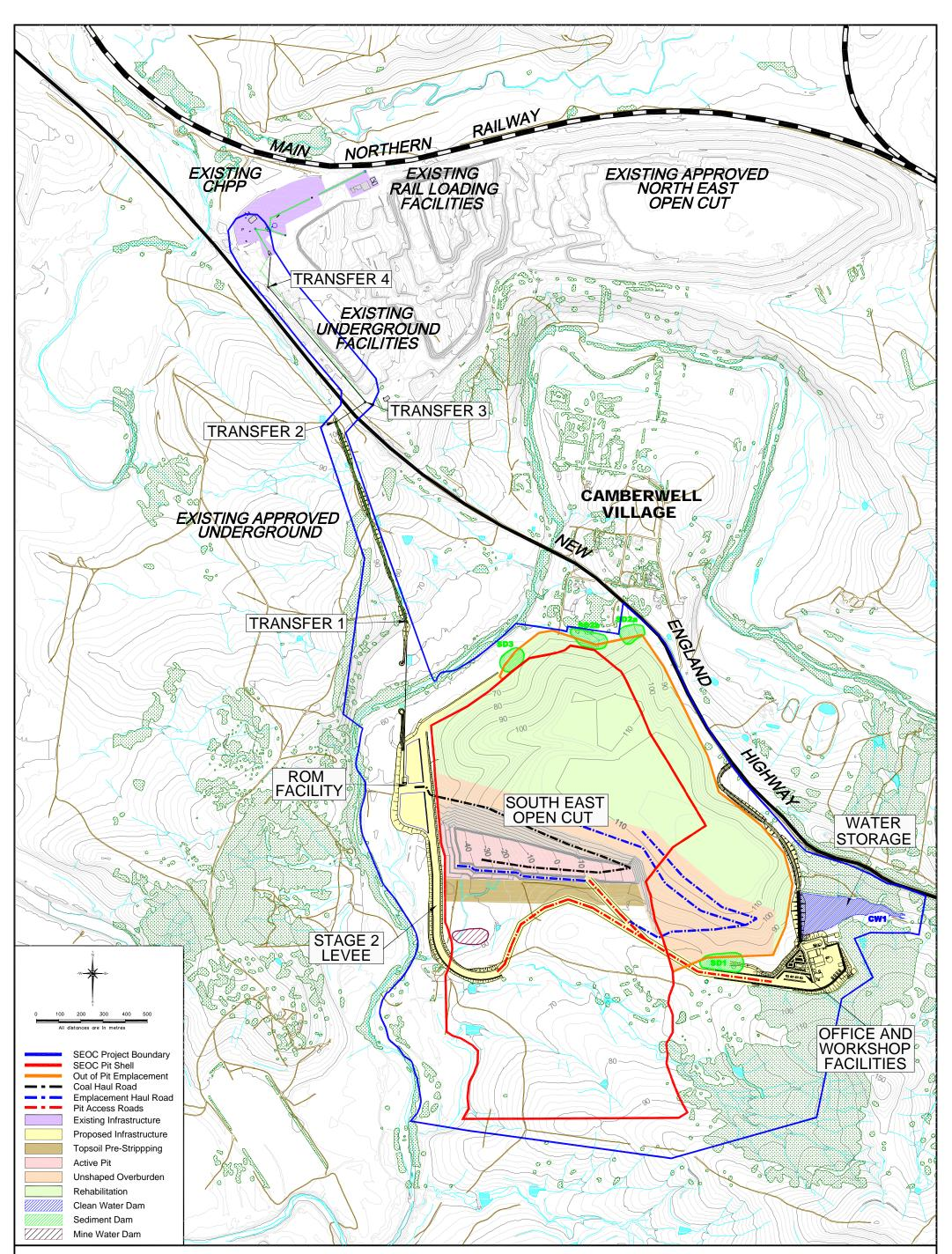
Prepared by Pegasus Technical

CAD FILE: 05010E.dwg



Prepared by Pegasus Technical

CAD FILE: 05012C.dwg



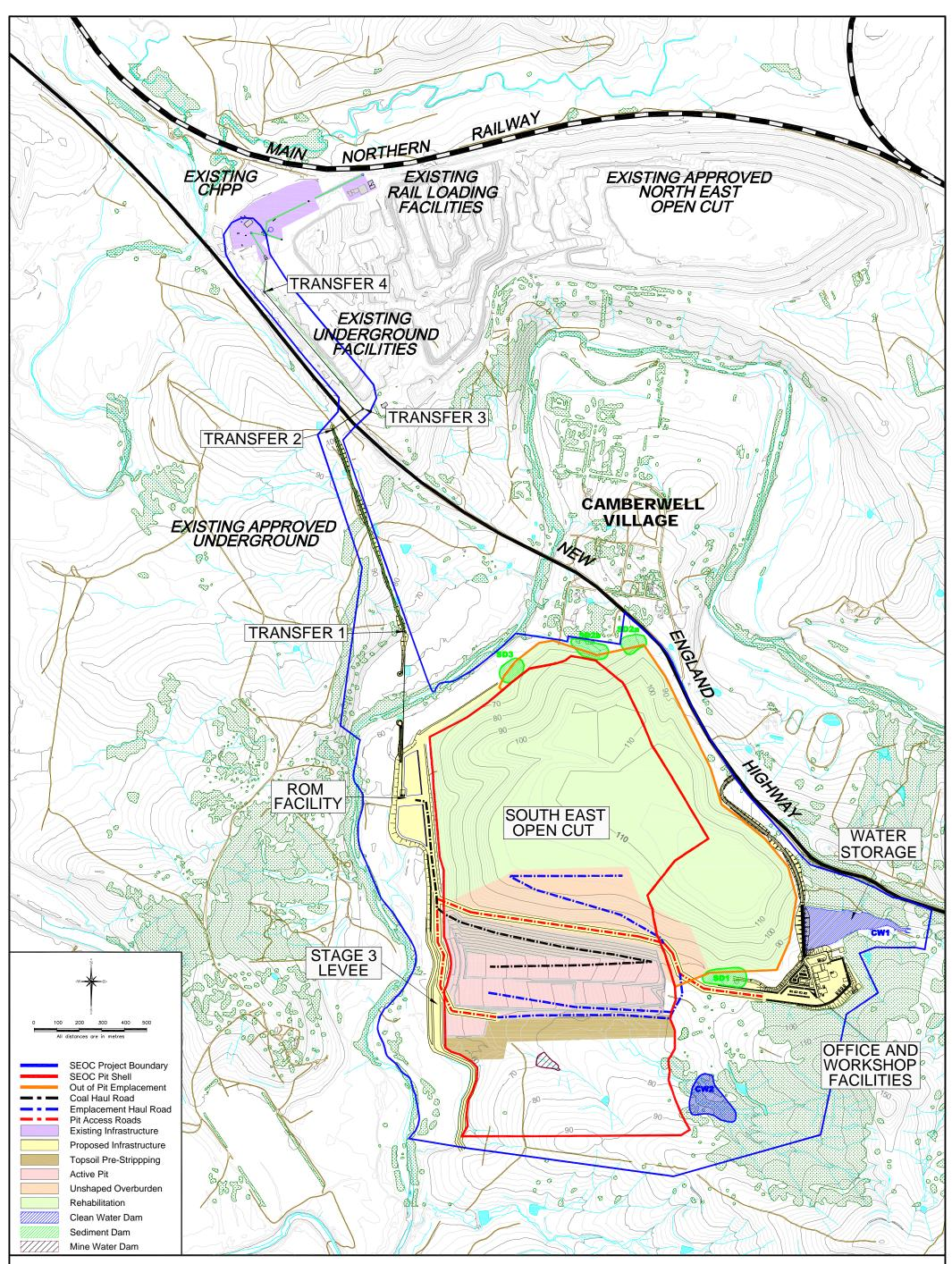


Proposed mining progression plan for Year 3

Plan 10

Prepared by Pegasus Technica

CAD File: 05013C.dwg



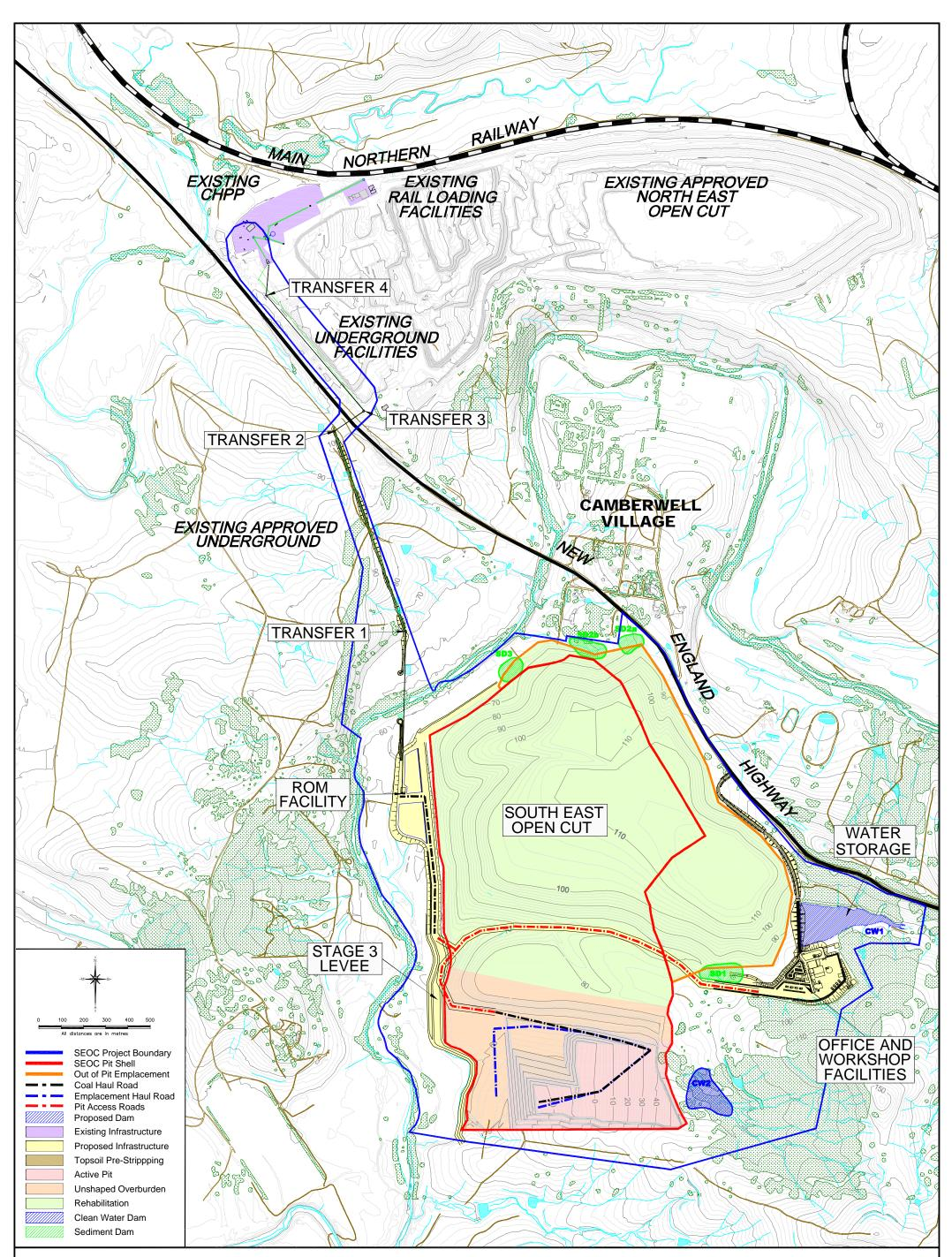


South East Open Cut Project Proposed mining progression plan for Year 5

Plan 11

Prepared by Pegasus Technica

CAD FILE: 05014C.dwg



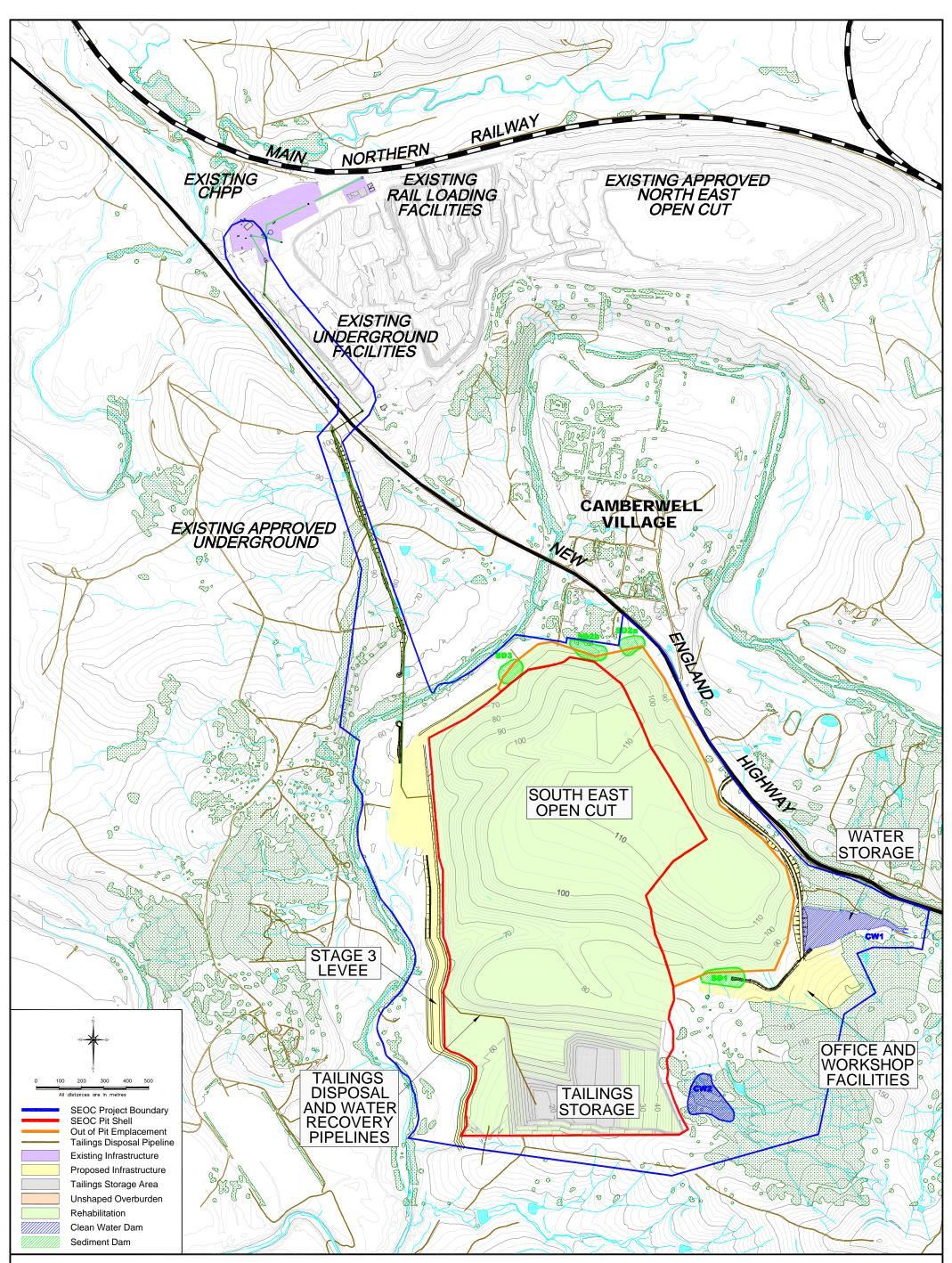


South East Open Cut Project Proposed mining progression plan for Year 7

Plan 12

Prepared by Pegasus Technica

CAD FILE: 05015C.dwg



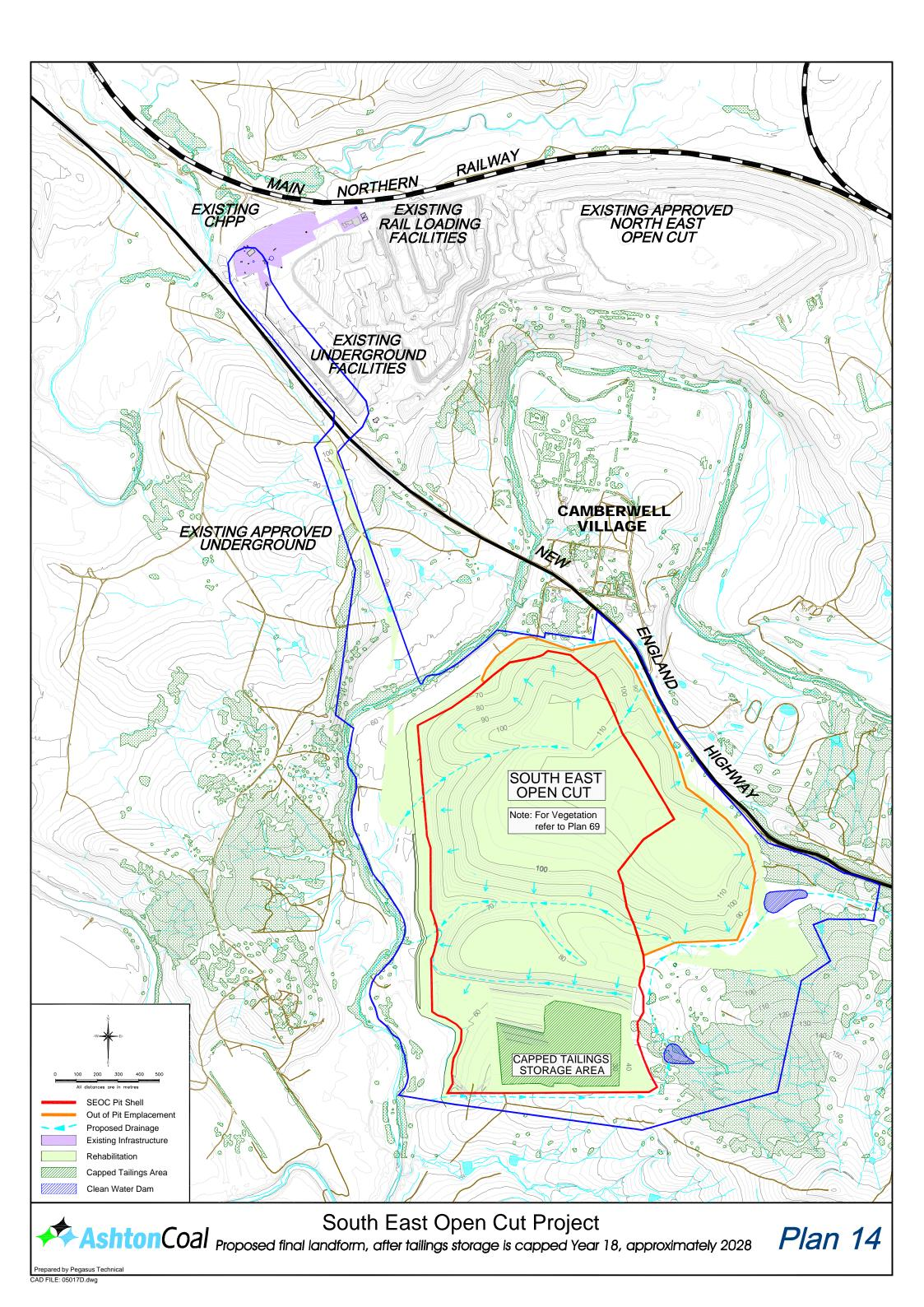


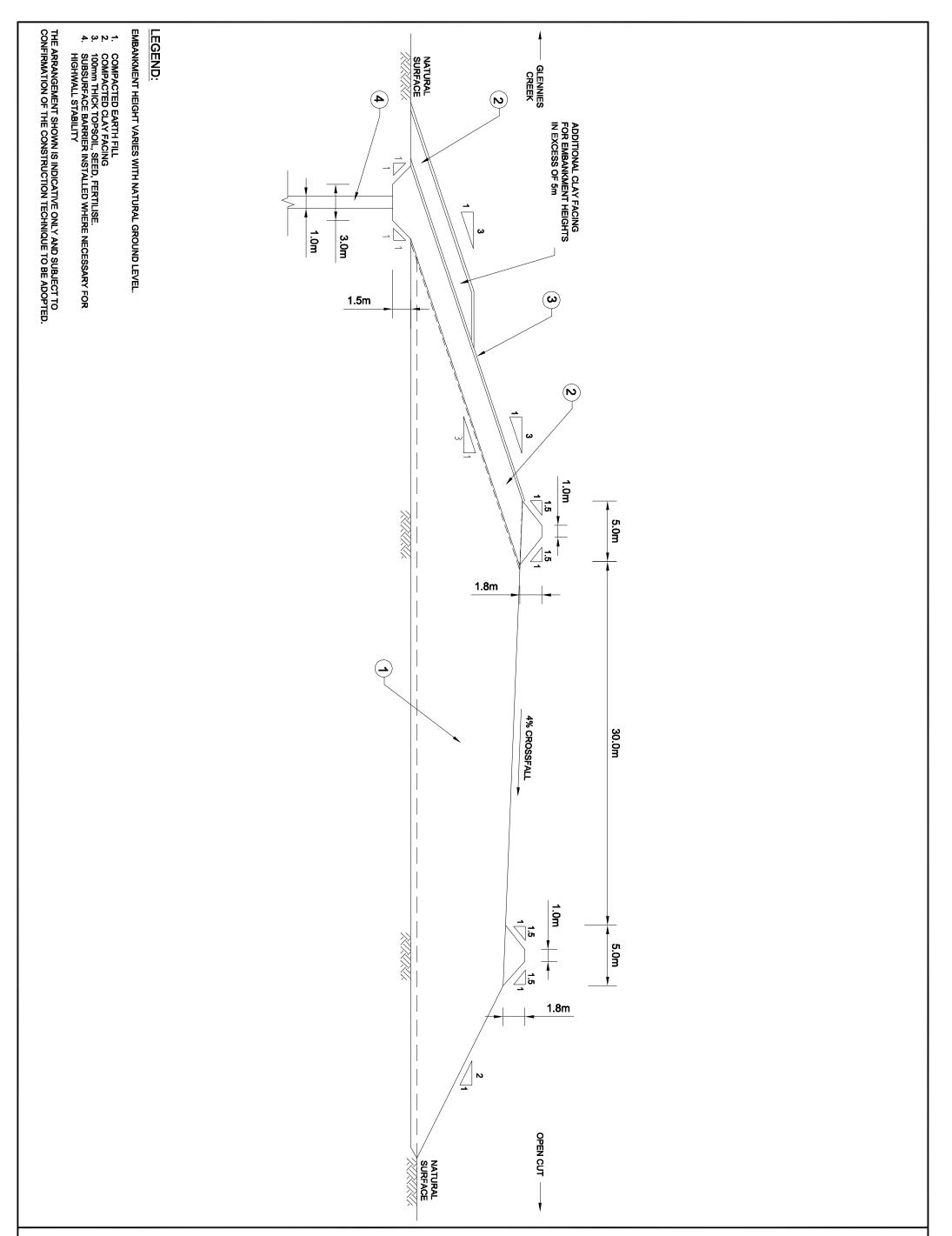
Proposed mining progression plan for Year 9 of the SEOC tailings deposition

Plan 13

Prepared by Pegasus Technica

CAD FILE: 05016C.dwg







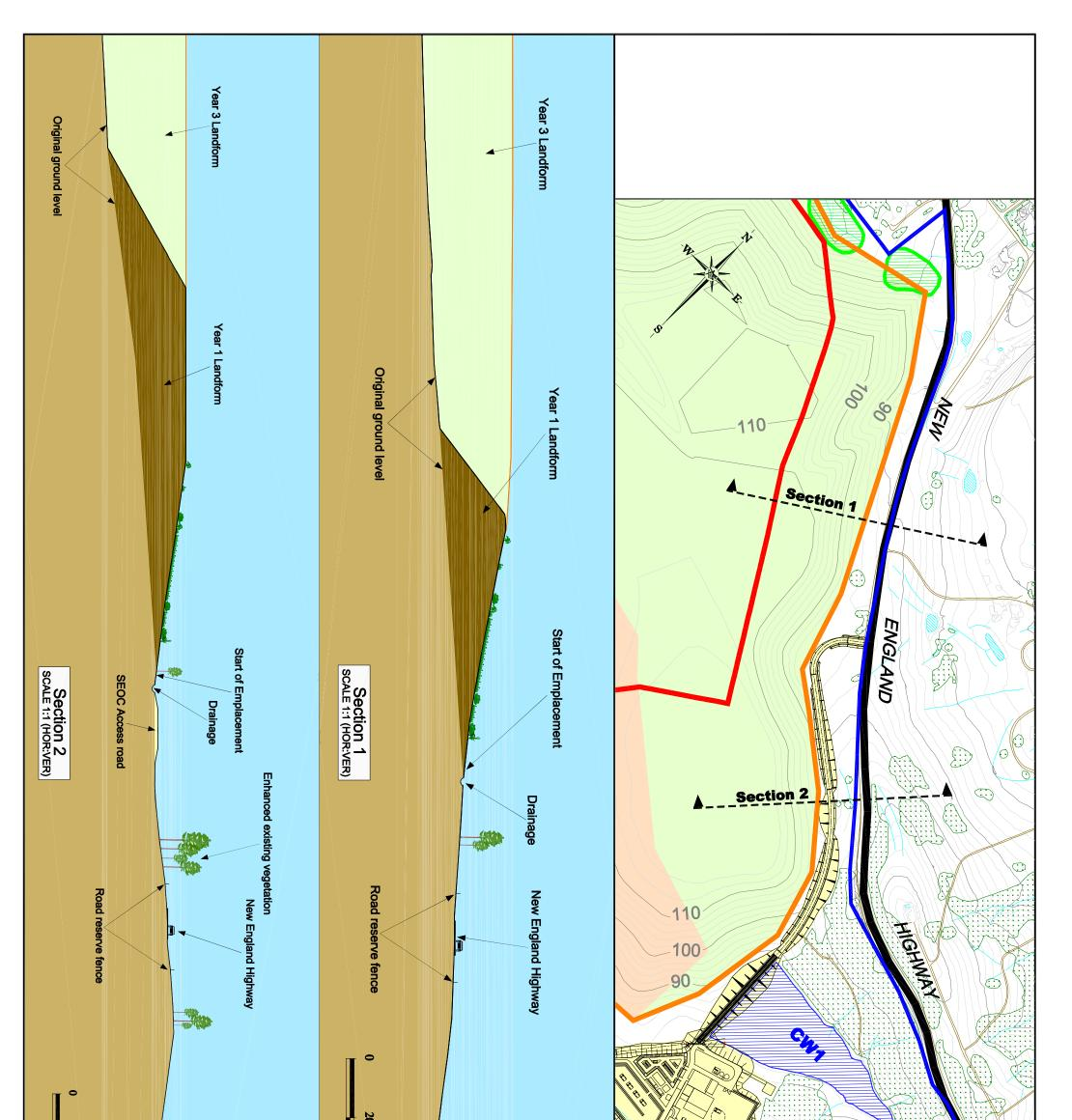
Conceptual cross section of proposed levee

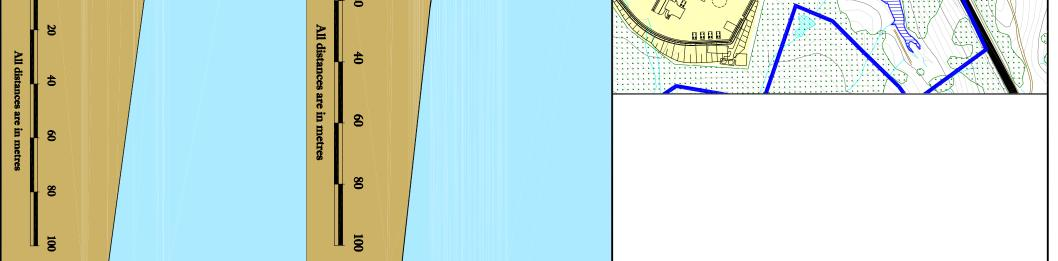
Parsons Brinckerhoff

Plan 15

Prepared by Pegasus Technica

CAD FILE: 05096D.dwg



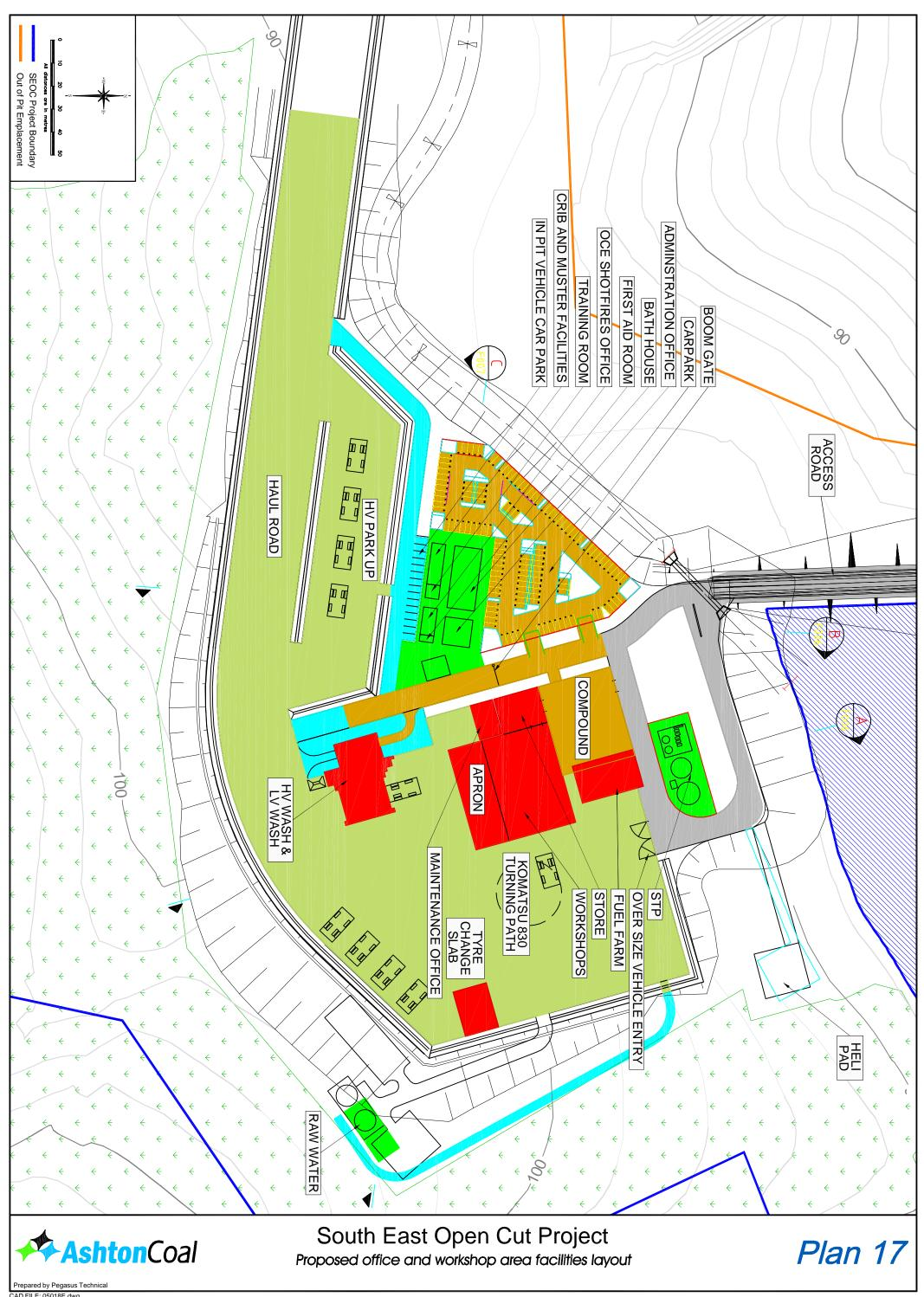




Cross sections of the proposed SEOC Year 3 environmental bund and out of pit emplacement Plan 16

Prepared by Pegasus Technical

CAD File: 05052C.dwg



CAD FILE: 05018E.dwg

