

June 2022

# Ashton Coal Monthly attended noise monitoring - June 2022

Prepared for Ashton Coal Operations Pty Ltd

## **Ashton Coal**

# **Monthly attended noise monitoring - June 2022**

Ashton Coal Operations Pty Ltd

E211192 RP#6

June 2022

Version	Date	Prepared by	Approved by	Comments
1	30 June 2022	Lucas Adamson	Katie Teyhan	

Approved by

Katie Teyhan Associate

30 June 2022

Level 3 175 Scott Street Newcastle NSW 2300

This report has been prepared in accordance with the brief provided by Ashton Coal Operations Pty Ltd and has relied upon the information collected at the time and under the conditions specified in the report. All findings, conclusions or recommendations contained in the report are based on the aforementioned circumstances. The report is for the use of Ashton Coal Operations Pty Ltd and no responsibility will be taken for its use by other parties. Ashton Coal Operations Pty Ltd may, at its discretion, use the report to inform regulators and the public.

© Reproduction of this report for educational or other non-commercial purposes is authorised without prior written permission from EMM provided the source is fully acknowledged. Reproduction of this report for resale or other commercial purposes is prohibited without EMM's prior written permission.

# **TABLE OF CONTENTS**

1	Intro	1						
2	Glos	sary of acoustic terms	2					
3	Nois	e limits	4					
	3.1	Operational and sleep disturbance noise limits	4					
	3.2	Cumulative noise criteria	5					
	3.3	Low frequency noise criteria	5					
4	Asse	ssment methodology	7					
	4.1	Attended noise monitoring	7					
	4.2	Instrumentation	7					
	4.3	Attended noise monitoring exceedance procedure	g					
	4.4	Determination of stability category	g					
5	Revi	ew of data and discussion	11					
	5.1	Summary	11					
	5.2	N2 - Camberwell Village (west)	13					
	5.3	5.3 N3 - Camberwell Village (north east)						
	5.4	N4 - South of New England Highway	15					
6	Cond	clusion	16					
Re	ferenc	es	17					
Аp	pendio	ces						
Арі	pendix /	A Project approval extract	A.1					
Арј	pendix	B EPL extract	B.1					
Арі	oendix (	C Calibration certificates	C.1					
Tal	bles							
Tak	ole 2.1	Glossary of acoustic terms	2					
Tak	ole 2.2	Perceived change in noise	3					
Tak	ole 3.1	Noise impact assessment criteria	4					
Tak	ole 3.2	One-third octave low-frequency noise thresholds	6					
Tak	ole 4.1	Attended noise monitoring locations	7					
Tak	ole 4.2	Stability categories and temperature lapse rates	10					
Tak	ole 5.1	Ashton Coal attended noise monitoring results –June 2022	12					

## Figures

Figure 2.1	Common noise levels	3
Figure 4.1	Noise monitoring locations and Ashton colliery boundary	8
Figure 5.1	N2 total measured one-third octave band frequencies	13
Figure 5.2	N3 total measured one-third octave band frequencies	14
Figure 5.3	N4 total measured one-third octave band frequencies	15

## 1 Introduction

EMM Consulting Pty Limited (EMM) was engaged to complete monthly attended noise surveys on behalf of Ashton Coal Operations Pty Ltd (Ashton Coal).

The purpose of the monitoring was to address requirements of the approved Ashton Coal Noise Management Plan (NMP), prepared to satisfy the requirements of the Development Consent DA 309-11-2001-I (DC) and Environment Protection License (EPL) 11879.

This report presents the results and findings of attended noise monitoring conducted on 9 and 10 June 2022.

The following material was referenced as part of this assessment:

- Department of Planning, Industry and Environment (DPIE), Development Consent 309-11-2001-I, as modified on 20 June 2016 (current as of 9 June 2022);
- Environment Protection Authority (EPA), Environment Protection License 11879, as varied on 3 February 2020 (current as of 9 June 2022);
- Ashton Coal Project Noise Management Plan (NMP), approved by DPIE on 23 September 2020 (current as of 9 June 2022);
- NSW EPA, Industrial Noise Policy (INP), 2000;
- NSW EPA, Industrial Noise Policy Application notes, 2017; and
- NSW EPA, Noise Policy for Industry (NPfI), 2017.

# **2** Glossary of acoustic terms

Several technical terms are discussed in this report. These are explained in Table 2.1.

 Table 2.1
 Glossary of acoustic terms

Term	Description
dB	Noise is measured in units called decibels (dB). There are several scales for describing noise, the most common being the 'A-weighted' scale. This attempts to closely approximate the frequency response of the human ear.
L <sub>A1</sub>	The 'A-weighted' noise level which is exceeded 1% of the time.
L <sub>A1,1</sub> minute	The 'A-weighted' noise level exceeded for 1% of the specified time period of 1 minute.
L <sub>A10</sub>	The 'A-weighted' noise level which is exceeded 10% of the time. It is approximately equivalent to the average of maximum noise level.
L <sub>A90</sub>	Commonly referred to as the background noise level. The 'A-weighted' noise level exceeded 90% of the time.
L <sub>Aeq</sub>	The energy average noise from a source. This is the equivalent continuous 'A-weighted' sound pressure level over a given period. The $L_{Aeq,15 \text{ minute}}$ descriptor refers to an $L_{Aeq}$ noise level measured over a 15-minute period.
L <sub>Amin</sub>	The minimum 'A-weighted' noise level received during a measuring interval.
L <sub>Amax</sub>	The maximum root mean squared 'A-weighted' sound pressure level (or maximum noise level) received during a measuring interval.
L <sub>Ceq</sub>	The equivalent continuous 'C-weighted' sound pressure level over a given period. The $L_{Ceq,15  minute}$ descriptor refers to an $L_{Ceq}$ noise level measured over a 15 minute period. C-weighting can be used to measure low frequency noise.
Day period	Monday – Saturday: 7 am to 6 pm, on Sundays and Public Holidays: 8 am to 6 pm.
Evening period	Monday – Saturday: 6 pm to 10 pm, on Sundays and Public Holidays: 6 pm to 10 pm.
Night period	Monday – Saturday: 10 pm to 7 am, on Sundays and Public Holidays: 10 pm to 8 am.
Temperature inversion	A meteorological condition where the atmospheric temperature increases with altitude.

It is useful to have an appreciation of decibels (dB), the unit of noise measurement. Table 2.2 gives an indication as to what an average person perceives about changes in noise levels. Examples of common noise levels are provided in Figure 2.1.

Table 2.2 Perceived change in noise

Change in sound pressure level (dB)	Perceived change in noise in surrounding environment
up to 2	not perceptible
3	just perceptible
5	noticeable difference
10	twice (or half) as loud
15	large change
20	four times (or quarter) as loud

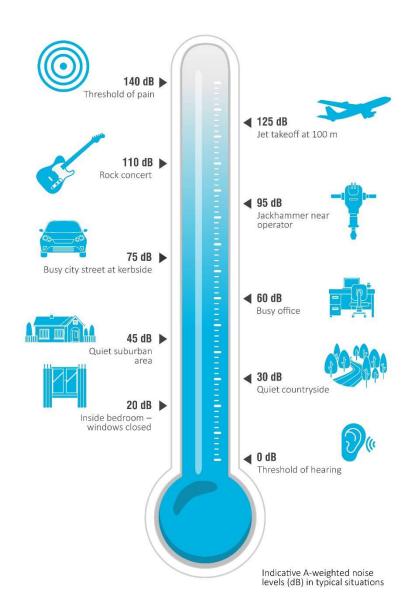


Figure 2.1 Common noise levels

## 3 Noise limits

## 3.1 Operational and sleep disturbance noise limits

Ashton Coal noise limits are provided in Table 1, Condition 2 of Appendix 6 of the DC and Condition L4.1 of the EPL. Extracts of the relevant sections of the DC and EPL pertaining to noise are provided in Appendix A and B, respectively. The approved NMP adopts three attended noise monitoring locations that are representative of residences outlined in the DC. The noise monitoring locations and relevant criteria are summarised in Table 3.1.

Table 3.1 Noise impact assessment criteria

Monitoring location	Day L <sub>Aeq,15 minute</sub> , dB	Evening L <sub>Aeq,15 minute</sub> , dB	Night L <sub>Aeq,15 minute</sub> , dB	Night L <sub>A1,1 minute</sub> , dB
N2	38	38	36	46
N3	38	38	36	46
N4	38	38	36	46

The DC and the EPL specify the following meteorological conditions under which noise limits do not apply:

- during periods of rain or hail;
- average wind speed at microphone height exceeds 5 metres per second (m/s);
- wind speeds greater than 3 m/s at 10 metres above ground level; and
- temperature inversion conditions greater than 3°C/100m.

For this assessment, the recorded  $L_{Amax}$  has been used as a conservative estimate of the  $L_{A1,1\,minute}$ . The INP application notes state that the EPA accepts sleep disturbance analysis based on either the  $L_{A1,1\,minute}$  or  $L_{Amax}$  metrics (EPA 2013), with use of  $L_{Amax}$  resulting in a more conservative assessment.

The DC and EPL state that modification factor corrections in the application notes to the INP (2017) shall be applied to the measured mine noise levels where applicable. The application notes to the INP state that Fact Sheet C of the NPfI (EPA 2017) now applies regarding the application of modifying factors.

#### 3.2 Cumulative noise criteria

Ashton Coal cumulative noise limits are provided in Condition 5 and Condition 6 of Schedule 3 of the DC. An extract of the conditions relevant to cumulative noise criteria is provided here.

5. The Applicant must implement all reasonable and feasible measures to ensure that the noise generated by the Ashton Mine Complex combined with the noise generated by other mines in the vicinity does not exceed the criteria in Table 4 at any residence on any privately-owned land or on more than 25 per cent of any privately-owned land (except for the noise affected residential receivers in Table 1).

Table 4: Cumulative Noise Criteria dB(A) LAeq (period)

Location	Day	Evening	Night
Camberwell Village	55	45	40
All other privately-owned land	50	45	40

Cumulative noise is to be measured in accordance with the relevant requirements of the NSW Industrial Noise Policy. Appendix 8 sets out the requirements for evaluating compliance with these criteria.

6. If the cumulative noise generated by the Ashton Mine Complex combined with the noise generated by other coal mines in the vicinity exceeds the criteria in Table 5 at any residence on privately-owned land or more than 25 per cent of any privately-owned land (except for the noise-affected residential receivers ion Table 1), then upon receiving a written request from the landowner, the Applicant must, together with the relevant mines, acquire the land on as equitable basis as possible, in accordance with the procedures in conditions 7 and 8 of schedule 4.

Table 5: Cumulative Noise Acquisition Criteria dB(A) LAeq (period)

Location	Day	Evening	Night
Camberwell Village	60	50	45
All other privately-owned land	55	50	45

Cumulative noise is to be measured in accordance with the relevant requirements of the NSW Industrial Noise Policy. Appendix 8 sets out the requirements for evaluating compliance with these criteria.

## 3.3 Low frequency noise criteria

Condition 3 of Appendix 8 of the DC states that noise generated by Ashton Coal is to be measured in accordance with the relevant requirements of the INP. The INP application notes state that Section 4 of the INP has been withdrawn and the modifying factor adjustments outlined in Fact Sheet C of the NPfI are to be used when assessing the characteristics of a noise source.

Fact sheet C of the NPfI (EPA 2017) provides guidelines for applying modifying factor corrections to account for low frequency noise emissions. The NPfI specifies that a difference of 15 dB or more between site 'C-weighted' and site 'A-weighted' noise emission levels identifies the potential for an unbalanced spectrum and potential increased annoyance.

Where a difference of 15 dB or more between site 'C-weighted' and site 'A-weighted' noise emission levels is identified, the one-third octave noise levels recorded should be compared to the values in Table C2 of the NPfI (EPA 2017), which has been reproduced in Table 3.2 below.

Table 3.2 One-third octave low-frequency noise thresholds

One-third octave L <sub>Zeq,15 minute</sub> threshold level													
Frequency (Hz)	10	12.5	16	20	25	31.5	40	50	63	80	100	125	160
dB (Z)	92	89	86	77	69	61	54	50	50	48	48	46	44

The following modifying factor correction is to be applied where the site 'C-weighted' and site 'A-weighted' noise emission level is 15 dB or more and:

- where any of the one-third octave noise levels in Table 3.2 are exceeded by up to and including 5 dB and cannot be mitigated, a 2 dB positive adjustment to measured/predicted A-weighted levels applies for the evening/night period; or
- where any of the one-third octave noise levels in Table 3.2 are exceeded by more than 5 dB and cannot be mitigated, a 5 dB positive adjustment to measured/predicted A-weighted levels applies for the evening/night period.

Hence, where relevant throughout each survey the operator has estimated the difference between site 'C-weighted' and site 'A-weighted' noise emission levels by matching audible sounds with the response of the analyser (L<sub>Ceq</sub>-L<sub>Aeq</sub>). Where this was deemed to be 15 dB or greater, the measured one-third octave frequencies have been compared to the values in Table 3.2 to identify the relevant modifying factor correction (if applicable). This method has been applied to this assessment as presented in Section 5.

It is of note that the NPfI (EPA 2017) states that low-frequency noise corrections only apply under the standard or noise-enhancing meteorological conditions.

## 4 Assessment methodology

## 4.1 Attended noise monitoring

To quantify noise emissions from Ashton Coal, 15-minute attended noise monitoring surveys were completed at representative locations as per the approved NMP. Noise monitoring locations and their coordinates are listed in Table 4.1 and are shown in Figure 4.1.

**Table 4.1** Attended noise monitoring locations

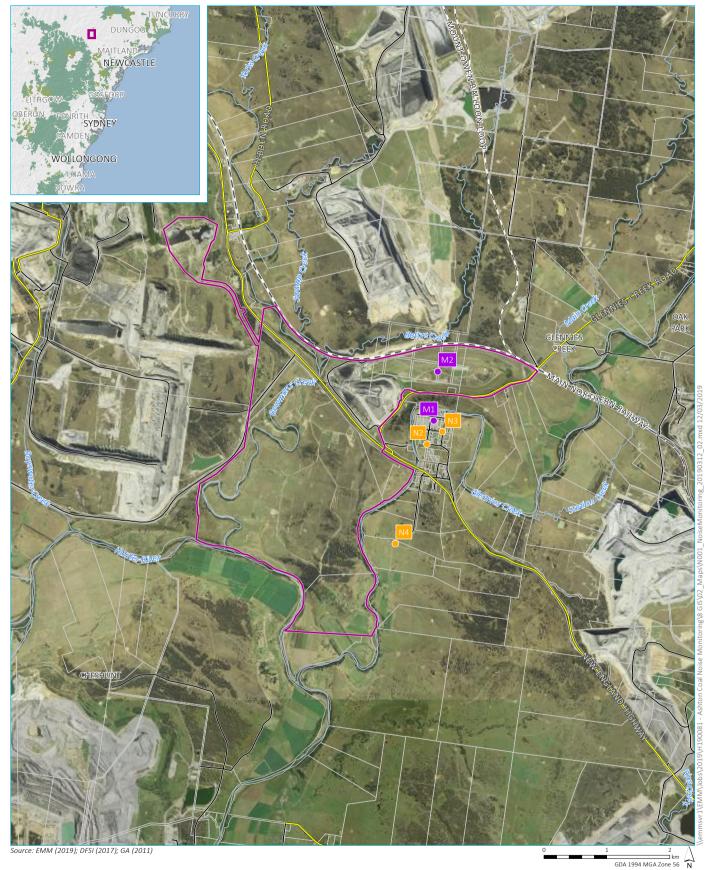
Monitoring location	Description	MGA56			
		Easting	Northing		
N2	Camberwell Village (west)	320297	6405670		
N3	Camberwell Village (north east)	320554	6405839		
N4	South of New England Highway	319776	6404101		

Attended noise monitoring is scheduled to be "unannounced" and, to EMM's knowledge, Ashton Coal were not aware of the monitoring prior to its commencing. Noise monitoring is avoided during any scheduled downtime or major maintenance. Information provided by Ashton Coal after completion of the noise monitoring confirmed that regular operations were occurring during the monitoring period.

Where possible throughout each survey, the operator has quantified the contribution of each significant noise source. This was done by matching audible sounds with the response of the analyser (where applicable) and/or via post-analysis of data (eg low pass filtering).

#### 4.2 Instrumentation

Brüel & Kjær 2250 Type 1 sound analysers (s/n 3029363 and 2759405) were used to conduct 15-minute attended measurements and record 1/3 octave frequency and statistical noise indices. The sound analysers were calibrated before and on completion of the survey using a Svantek SV-36 calibrator (s/n 79952). The instrumentation's calibration certificates are provided in Appendix C.



KEY

Site boundary

Noise monitoring location

Meteorological station

– – Rail line

— Main road

— Local road

— Watercourse/drainage line

Cadastral boundary

Noise monitoring locations and Ashton colliery boundary

Ashton Coal Monthly attended noise monitoring Figure 4.1



## 4.3 Attended noise monitoring exceedance procedure

Ashton Coal has developed an attended monitoring exceedance procedure that is to be implemented if measurements show Ashton Coal noise emissions are above the relevant noise criteria. This response plan is implemented if site noise levels are determined to be above the relevant noise criteria and when noise limits are applicable due to suitable meteorological conditions. The following noise management initiatives are implemented:

- Consultant will record the reading and advise Ashton Coal of the exceedance. Ashton Coal will implement remedial action as required.
- A follow up measurement is to be conducted (within 75 minutes after the first measurement and no earlier than 10 pm).
- If the follow up measurement indicates that site noise levels are above the relevant noise criteria and that noise limits are applicable, the consultant will record the result, note the site has failed and is deemed a 'noise affected night' at that location. An additional monitoring test should be scheduled to be undertaken at the same location within one week and move on to the next monitoring location.
- If the follow up measurement indicates that site noise levels are below the relevant noise criteria and that noise limits are applicable, the consultant will record the result, note the site has passed, schedule an additional monitoring test to be undertaken at the location within one week and move on to the next monitoring location.

## 4.4 Determination of stability category

As per Condition L4.4, this assessment determined the stability categories throughout the attended monitoring period using the direct measurement method as per Appendix E2 of the INP (EPA 2000).

The temperature lapse rate between the two weather stations (M1 – Sentinex Unit 40 located in Camberwell Village and M2 – Ashton Coal 'repeater' meteorological station located in the north eastern open cut (NEOC) area) was calculated using the following formula:

Temperature lapse rate =  $(\Delta T) \times (100/(\Delta H))$ 

## Where:

- $\Delta T$  = temperature measured at M2 (at 10 metres above ground level) minus temperature measured at M1 (at 10 metres above ground level); and
- $\Delta H$  = the vertical height difference between M2 and M1 (equal to 73 metres).

Table E1 of the INP (EPA 2000) is reproduced in Table 4.2 and presents the stability categories and associated ranges in temperature lapse rates.

 Table 4.2
 Stability categories and temperature lapse rates

Stability category	Temperature lapse rate (ΔT) (°C/100 m)
A	ΔT < -1.9
В	-1.9 ≤ ΔT < -1.7
С	-1.7 ≤ ΔT < -1.5
D	-1.5 ≤ ΔT < -0.5
E	-0.5 ≤ ΔT < 1.5
F	1.5 ≤ ΔT < 4.0
G	ΔT ≥ 4.0

Source: INP (EPA 2000).

Other meteorological data, such as wind speed, has been sourced directly from meteorological station M2 since it is more representative of the weather conditions nearer to the Ashton Coal noise sources.

## 5 Review of data and discussion

## 5.1 Summary

Results of attended noise measurements are summarised in Table 5.1. Ashton Coal contribution and total mine noise were determined for each survey using in-field observations and post-analysis of data as required (eg removing higher frequencies that are not mine related, ie above 630 Hz). Attended monitoring was completed on 9 and 10 June 2022. Noise from Ashton Coal operations was audible during all three operator-attended noise surveys.

The meteorological data for the monitoring period was sourced from Ashton Coal's two weather stations (M1 and M2) to determine applicability of criteria in accordance with the DC and EPL. Noise limits were found to be not applicable during all three measurements due to the presence of wind speeds greater than 3 m/s at the time of the measurements.

Low frequency noise is typically conservatively assessed by comparison of the total measured one-third octave L<sub>Aeq</sub> noise levels to the NPfI one-third octave low-frequency noise thresholds, where site is audible.

Given that noise limits were not applicable during any of the three measurements due to relatively high wind speeds, LFN modifying factors were not applied to site or cumulative noise levels at any of the monitoring locations. Notwithstanding the preceding, it is noted that total measured noise levels exceeded the relevant LFN thresholds during one of the three measurements (at N3).

Ashton Coal noise contributions and cumulative mine noise contributions were below (ie complied with) the relevant noise limits at all monitoring locations.

Table 5.1 Ashton Coal attended noise monitoring results –June 2022

					Total r	noise leve	els, dB			Site con	tributio	ns, dB	Noise limits, dB		Meteorological		Comments
Location	Date	Start time	L <sub>Amin</sub>	L <sub>A90</sub>	L <sub>Aeq</sub>	L <sub>A10</sub>	L <sub>A1</sub>	L <sub>Amax</sub>	L <sub>Ceq</sub>	LFN mod. factor <sup>1</sup>	L <sub>Aeq</sub>	L <sub>Amax</sub> <sup>2</sup>	L <sub>Aeq</sub>	L <sub>Amax</sub> <sup>2</sup>	conditions <sup>3</sup> limits apply (Y/N)	dB	
N2	9/6	23:55	37	40	44	47	51	55	61	Nil	34	36	36	46	5.2 m/s @ 299° E class stability -0.1°C/100m VTG N	N/A	Ashton Coal mine hum consistently audible. Other mines in the vicinity (33 dB L <sub>Aeq,15 minute</sub> ), insects, frogs and wind in foliage consistently audible. Traffic on the New England Highway frequently audible. Trains on the main line (unrelated to Ashton Coal) occasionally audible.
N3	10/6	00:15	38	41	50	48	53	76	62	Nil	33	36	36	46	6.1 m/s @ 296° E class stability 0.0°C/100m VTG N	N/A	Ashton Coal mine hum consistently audible. Other mines in the vicinity (34 dB L <sub>Aeq,15 minute</sub> ), insects, frogs and wind in foliage consistently audible. Traffic on the New England Highway and dogs barking frequently audible. Trains on the main line (unrelated to Ashton Coal) and a traffic passby occasionally audible.
N4	10/6	00:20	33	35	39	41	46	65	62	Nil	<30	<30	36	46	6.1 m/s @ 296° E class stability 0.0°C/100m VTG N	N/A	Ashton Coal mine hum just audible. Other mines in the vicinity (34 dB L <sub>Aeq,15 minute</sub> ) and traffic on the New England Highway consistently audible.

Notes: 1. Modifying factor correction for low frequency noise in accordance with Fact Sheet C of the NPfl (refer Section 3.3).

<sup>2.</sup> For assessment purposes the  $L_{Amax}$  and the  $L_{A1,1\,minute}$  are interchangeable.

<sup>3.</sup> Meteorological data were taken as an average over 15 minutes from the Ashton Coal weather station (Refer to Section 5.1). VTG assumes the temperature sensors on the two weather stations are in proper working order and calibrated to manufacturers requirements.

<sup>4.</sup> IA = inaudible.

<sup>5.</sup> N/A = not applicable.

## 5.2 N2 - Camberwell Village (west)

Ashton Coal operations were consistently audible during the entire operator-attended noise survey including mine hum. The Ashton Coal mine noise contribution was estimated at up to 34 dB L<sub>Aeq,15 minute</sub>. Mine hum from site generated an estimated 36 dB L<sub>Amax</sub>. Ashton Coal noise contributions would have complied with the DC and EPL noise limits, had they applied. Other ambient noise sources included other mines in the vicinity, insects, frogs, traffic on the New England Highway, wind in foliage and trains on the main line (unrelated to Ashton Coal). A graph of the total linear noise levels measured in each one-third octave frequency bands is shown in Figure 5.1.

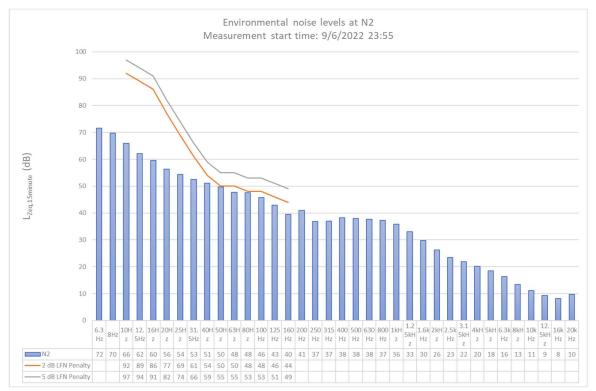


Figure 5.1 N2 total measured one-third octave band frequencies

Other mining operations in the vicinity were consistently audible during the operator-attended noise survey at monitoring location N2. The total cumulative mine noise contribution was estimated to be 34 dB  $L_{Aeq,night}$  (ie Ashton Coal mine noise of 34 dB  $L_{Aeq,15 \, minute}$  + Other mine noise of 33 dB  $L_{Aeq,15 \, minute}$  - 3 dB). This is below the cumulative mine noise night-time criterion (ie  $L_{Aeq,night}$  40 dB). Therefore, the total cumulative mine  $L_{Aeq,night}$  noise contribution was below the cumulative mine noise criterion.

## 5.3 N3 - Camberwell Village (north east)

Ashton Coal operations were consistently audible during the entire operator-attended noise survey including mine hum. The Ashton Coal mine noise contribution was estimated at up to 33 dB L<sub>Aeq,15 minute</sub>. Mine hum from site generated an estimated 36 dB L<sub>Amax</sub>. Ashton Coal noise contributions would have complied with the DC and EPL noise limits, had they applied. Other ambient noise sources included other mines in the vicinity, insects, frogs, traffic on the New England Highway, wind in foliage, dogs barking, a traffic passby and trains on the main line (unrelated to Ashton Coal). A graph of the total linear noise levels measured in the one-third octave frequency bands is shown in Figure 5.2.

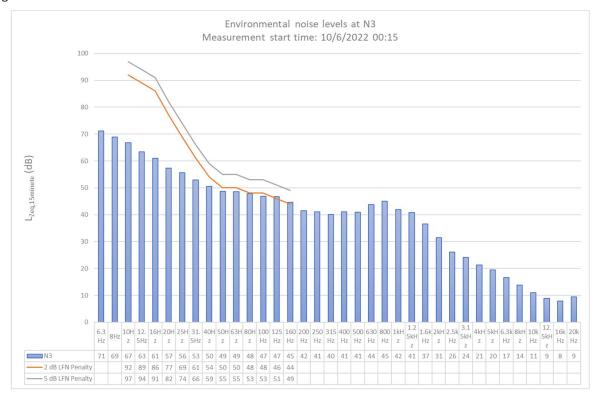


Figure 5.2 N3 total measured one-third octave band frequencies

Other mining operations in the vicinity were consistently audible during the operator-attended noise survey at monitoring location N3. The total cumulative mine noise contribution was estimated to be 33 dB  $L_{Aeq,night}$  (ie Ashton Coal mine noise of 33 dB  $L_{Aeq,15 \, minute}$  + Other mine noise of 33 dB  $L_{Aeq,15 \, minute}$  - 3 dB). This is below the cumulative mine noise night-time criterion (ie  $L_{Aeq,night}$  40 dB). Therefore, the total cumulative mine  $L_{Aeq,night}$  noise contribution was below the cumulative mine noise criterion.

## 5.4 N4 - South of New England Highway

Ashton Coal operations were just audible during the entire operator-attended noise survey including mine hum. The Ashton Coal mine noise contribution was estimated at up to <30 dB  $L_{Aeq,15 \, minute}$ . Mine hum from site generated an estimated <30 dB  $L_{Amax}$ . Ashton Coal noise contributions would have complied with the DC and EPL noise limits, had they applied. Other ambient noise sources included other mines in the vicinity and traffic on the New England Highway. A graph of the total linear noise levels measured in one-third octave frequency bands is shown below in Figure 5.3.

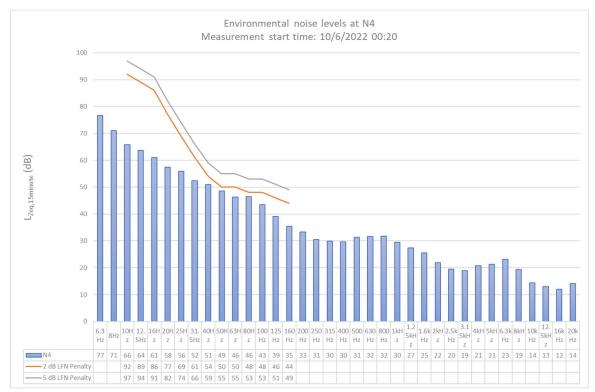


Figure 5.3 N4 total measured one-third octave band frequencies

Other mining operations in the vicinity were consistently audible during the operator-attended noise survey at monitoring location N4. The total cumulative mine noise contribution was estimated to be  $<31 \text{ dB } L_{Aeq,night}$  (ie Ashton Coal mine noise of  $<30 \text{ dB } L_{Aeq,15 \text{ minute}}$  + other mine noise of  $34 \text{ dB } L_{Aeq,15 \text{ minute}}$  - 3 dB as per NPfl methodology). This is below the cumulative mine noise night-time criterion (ie  $L_{Aeq,night}$  40 dB). Therefore, the total cumulative mine  $L_{Aeq,night}$  noise contribution was below the cumulative mine noise criterion.

## **6** Conclusion

EMM has completed a review of mine noise from Ashton Coal within the surrounding community based on attended measurements conducted on 9 and 10 June 2022.

The applicability of noise limits was assessed with reference to Ashton Coal's two meteorological stations (M1 and M2) located to the east of the site. Noise limits were found to be not applicable during all three measurements due to the presence of wind speeds greater than 3 m/s at the time of the measurements.

The assessment of noise contributions from site included consideration of modifying factors for noise characteristics, where relevant, and in accordance with the DC and EPL.

Ashton Coal noise contributions and cumulative mine noise contributions were at or below (satisfied) the relevant noise limits at all monitoring locations for this round of monitoring.

## **References**

Ashton Coal Noise Management Plan, 2017.

NSW Department of Planning, Industry and Environment, Development Consent DA309-11-2001-I, 2016.

NSW Environment Protection Authority, Environment Protection License 11879.

NSW Environment Protection Authority, Industrial Noise Policy, 2000.

NSW Environment Protection Authority, Industrial Noise Policy Application notes, 2017.

NSW Environment Protection Authority, Noise Policy for Industry, 2017.

Appendix A
Project approval extract



# APPENDIX 6 ALTERNATE NOISE CONDITIONS

#### NOISE

## Application

 Conditions 2 to 3 below have effect during times when open cut mining operations are not being undertaken at the Ashton Mine Complex, in the opinion of the Secretary.

#### **Noise Criteria**

Except for the noise-affected land in Table 1 of Schedule 3, the Applicant must ensure that the noise
generated by the development does not exceed the criteria in Table 1 at any residence on privatelyowned land or on more than 25 per cent of any privately-owned land.

Table 1: Noise Criteria dB(A)

Receiver	Receiver	Day	Evening	Night	Night
No.		(L <sub>Aeq (15min)</sub> )	(L <sub>Aeq (15min)</sub> )	(L <sub>Aeq (15min)</sub> )	(L <sub>A1 (1 min)</sub> )
-	All privately-owned land	38	38	36	46

Noise generated by the development is to be measured in accordance with the relevant requirements of the NSW Industrial Noise Policy. Appendix 8 sets out the requirements for evaluating compliance with these criteria.

However, these noise criteria do not apply if the Applicant has an agreement with the relevant owner/s of the residence/land to generate higher noise levels, and the Applicant has advised the Department in writing of the terms of this agreement.

#### **Additional Noise Mitigation Measures**

3. Upon receiving a written request from the owner of any residence on any privately-owned land where subsequent operational noise monitoring shows the noise generated by the development exceeds the noise limits in Table 2, the Applicant must implement additional reasonable and feasible noise mitigation measures (such as double glazing, insulation, and/or air conditioning) at the residence in consultation with the owner.

If within 3 months of receiving this request from the landowner, the Applicant and the landowner cannot agree on the measures to be implemented, or there is a dispute about the implementation of these measures, then either party may refer the matter to the Secretary for resolution.

Table 2: Additional Noise Mitigation Criteria dB(A) LAeq (15min)

Receiver	Receiver	Day	Evening	Night
No.		(L <sub>Aeq (15min)</sub> )	(L <sub>Aeq (15min)</sub> )	(L <sub>Aeq (15min)</sub> )
-	All privately-owned land	38	38	38

## Notes:

- Noise generated by the development is to be measured in accordance with the relevant requirements of the NSW Industrial Noise Policy. Appendix 8 sets out the requirements for evaluating compliance with these criteria.
- For this condition to apply, the exceedance of the criteria must be systemic.

# APPENDIX 8 NOISE COMPLIANCE ASSESSMENT

## Compliance Monitoring

- 1. Attended monitoring is to be used to evaluate compliance with the relevant conditions of this approval.
- Data collected for the purposes of determining compliance with the relevant conditions of this approval is to be excluded under the following meteorological conditions:
  - a) during periods of rain or hail;
  - b) average wind speed at microphone height exceeds 5 m/s;
  - c) wind speeds greater than 3 m/s measures at 10 m above ground level; and
  - d) temperature inversion conditions greater than 3°C/100m.
- Unless otherwise agreed with the Secretary, this monitoring is to be carried out in accordance with the relevant requirements relating for reviewing performance set out in the NSW Industrial Noise Policy (as amended from time to time), in particular the requirements relating to:
  - a) monitoring locations for the collection of representative noise data;
  - b) equipment used to collect noise data, and conformity with Australian Standards relevant to such equipment; and
  - modifications to noise data collected, including for the exclusion of extraneous noise and/or penalties for modifying factors apart from adjustments for duration.
- 4. To the extent that there is any inconsistency between the Industrial Noise Policy and the requirements set out in this Appendix, the Appendix prevails to the extent of the inconsistency.

## **Determination of Meteorological Conditions**

 Except for wind speed at microphone height, the data to be used for determining meteorological conditions shall be that recorded by the meteorological station located in the vicinity of the site (as required by condition 18 of Schedule 3).

# Appendix B EPL extract



# **Environment Protection Licence**

Licence - 11879



## L3 Waste

- L3.1 The licensee must not cause, permit or allow any waste to be received at the premises unless specified in this licence.
- L3.2 The Licensee must not dispose of waste on the premises unless authorised by a condition of this Licence.

## L4 Noise limits

L4.1 Noise from the premises must not exceed the noise limits specified in the table below.

Residences referenced in this table are from the consent DA 309-11-2001-i and summarised in the EPA reference DOC19/761196.

Location	Day LAeq(15 minute)	Evening LAeq(15 minute)	Night LAeq(15 minute)	Night LAeq(1 minute)
EPA Point 13	38	38	36	46
EPA Point 14	38	38	36	46
EPA Point 15	38	38	36	46
All other privately owned residences	38	38	36	46

- L4.2 For the purpose of Condition L4.1:
  - a) Day is defined as the period from 7am to 6pm Monday to Saturday and 8am to 6pm Sundays and Public Holidays,
  - b) Evening is defined as the period from 6pm to 10pm, and
  - c) Night is defined as the period from 10pm to 7am Monday to Saturday and 10pm to 8am Sundays and Public Holidays
- L4.3 The noise emission limits identified in condition L4.1 apply under the following meteorological conditions:
  - a) wind speeds up to 3m/s at 10m above ground level; and
  - b) temperature inversion conditions up to 3 degrees C/100m.
- L4.4 For the purposes of condition L4.1:
  - a) Data recorded by the closest and most representative meteorological station installed on the premises at EPA Identification Point 12 must be used to determine meteorological conditions; and
  - b) Temperature inversion conditions (stability category) are to be determined by the methods referred to in Fact Sheet D of the Noise Policy for Industry (2017) using EPA Identification Points 12 and 32.

## 4 Operating Conditions

# Appendix C Calibration certificates





**CERTIFICATE NO: C30591** 

EQUIPMENT TESTED: Sound Level Calibrator

Manufacturer: Syantek

Type No: SV-36 Serial No: 79952

Owner: EMM Consulting Pty Ltd

L3, 175 Scott Street Newcastle, NSW 2300

Tests Performed: Measured Output Pressure level, Frequency & Distortion

Comments: See Details overleaf All Test Passed

Pre- Adj	Adj Y/N	Output: (dB re 20 µPa)	Frequency (Hz)	THD&N (%)
NA	N	94.12 dB	999.99 Hz	1.58 %
NA	N	114.05 dB	999.99 Hz	1.12 %
ertainty		±0.11 dB	±0.05%	±0.20 %
	Adj NA NA	Adj Y/N NA N NA N	Adj Y/N (dB re 20 μPa)  NA N 94.12 dB  NA N 114.05 dB	Adj         Y/N         (dB re 20 μPa)         (Hz)           NA         N         94.12 dB         999.99 Hz           NA         N         114.05 dB         999.99 Hz

Uncertainty (at 95% c.l.) k=2

CONDITION OF TEST:

Ambient Pressure 1007 hPa ±1 hPa Date of Receipt: 16/09/2021 Date of Calibration: 16/09/2021 Temperature 21 °C ±1° C **Relative Humidity** 43 % ±5% Date of Issue: 16/09/2021

Acu-Vib Test AVP02 (Calibrators)

Procedure: Test Method: AS IEC 60942 - 2017

CHECKED BY: .

AUTHORISED SIGNATURE:

Accredited for compliance with ISO/IEC 17025 - Calibration Results of the tests, calibration and/or measurements included in this document are traceable to SI units through reference equipment that has been calibrated by the Australian National Measurement Institute or

other NATA accredited laboratories demonstrating traceability.

This report applies only to the item identified in the report and may not be reproduced in part.

The uncertainties quoted are calculated in accordance with the methods of the ISO Guide to the Uncertainty of Measurement and quoted at a coverage factor of 2 with a confidence interval of approximately 95%.



Accredited Lab No. 9262 Acoustic and Vibration Measurements

Acu-Vib Electronics CALIBRATIONS SALES RENTALS REPAIRS

Head Office & Calibration Laboratory Unit 14, 22 Hudson Ave. Castle Hill NSW 21 (02) 9680 8133 www.acu-vib.com.au

Page 1 of 2 Calibration Certificate AVCERT02.1 Rev.2.0 14.04.2021



The Calibration Laboratory Skodsborgvej 307, DK-2850 Nærum, Denmark





## CERTIFICATE OF CALIBRATION

No: CDK2007931

Page 1 of 12

## **CALIBRATION OF**

Sound Level Meter:

Brüel & Kjær Type 2250

No: 3029363 Id: -

Microphone:

Brüel & Kjær Type 4189

No: 3260501

PreAmplifier:

Brüel & Kjær Type ZC-0032

No: 30109

Supplied Calibrator:

None

Software version:

BZ7222 Version 4.7.6

Pattern Approval:

Instruction manual:

BE1712-22

## **CUSTOMER**

EMM Consulting Ground Floor, Suite 1 20 Chandos Street 2065 St Leonards

New South Wales, Australia

## **CALIBRATION CONDITIONS**

Preconditioning:

4 hours at  $23^{\circ}C \pm 3^{\circ}C$ 

Environment conditions:

See actual values in sections.

## **SPECIFICATIONS**

The Sound Level Meter Brüel & Kjær Type 2250 has been calibrated in accordance with the requirements as specified in IEC 61672-1:2013 class 1. Procedures from IEC 61672-3:2013 were used to perform the periodic tests. The accreditation assures the traceability to the international units system SI.

## **PROCEDURE**

The measurements have been performed with the assistance of Brüel & Kjær Sound Level Meter Calibration System 3630 with application software type 7763 (version 8.2 - DB: 8.20) by using procedure B&K proc 2250, 4189 (IEC 61672:2013).

## RESULTS

Calibration Mode: Calibration as received.

The reported expanded uncertainty is based on the standard uncertainty multiplied by a coverage factor k = 2 providing a level of confidence of approximately 95 %. The uncertainty evaluation has been carried out in accordance with EA-4/02 from elements originating from the standards, calibration method, effect of environmental conditions and any short time contribution from the device under calibration.

Date of calibration: 2020-11-26

Date of issue: 2020-11-26

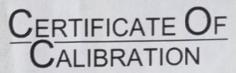
Lene Petersen

Calibration Technician

Erik Bruus Approved Signatory

Reproduction of the complete certificate is allowed. Parts of the certificate may only be reproduced after written permission.

rsen



CERTIFICATE No: SLM31670

**EQUIPMENT TESTED: Sound Level Meter** 

Manufacturer: B&K

Type No: 2250

Mic. Type: 4189

Pre-Amp. Type: ZC0032

Filter Type: 1/3 Octave

Owner: EMM Consulting

Level 3, 175 Scott Street Newcastle, NSW 2300

Tests Performed: IEC 61672-3:2013 & IEC 61260-3:2016

Comments: All Test passed for Class 1. (See overleaf for details)

CONDITIONS OF TEST:

**Temperature** 

**Ambient Pressure** 

**Relative Humidity** 

992 hPa ±1 hPa

26 °C ±1° C

48 % ±5%

Date of Receipt: 02/02/2022

Serial No: 2759405

Serial No: 2983733

Test No: F031671

Serial No: 22666

Date of Calibration: 02/02/2022

Date of Issue: 03/02/2022

Acu-Vib Test Procedure: AVP10 (SLM) & AVP06 (Filters)

**CHECKED BY:** 

**AUTHORISED SIGNATURE:** 

Jack Kielt

Accredited for compliance with ISO/IEC 17025 - Calibration Results of the tests, calibration and/or measurements included in this document are traceable to SI units through reference equipment that has been calibrated by the Australian National Measurement Institute or other NATA accredited laboratories demonstrating traceability.

This report applies only to the item identified in the report and may not be reproduced in part.

The uncertainties quoted are calculated in accordance with the methods of the ISO Guide to the Uncertainty of Measurement and quoted at a coverage factor of 2 with a confidence interval of approximately 95%.



Accredited Lab No. 9262 Acoustic and Vibration Measurements

Acu-Vib Electronics CALIBRATIONS SALES RENTALS REPAIRS

Head Office & Calibration Laboratory Unit 14, 22 Hudson Ave. Castle Hill NSW 2154 (02) 9680 8133 www.acu-vib.com.au

Page 1 of 2 Calibration Certificate AVCERT10.14 Rev.2.0 14/04/2021

## **Australia**

#### **SYDNEY**

Ground floor 20 Chandos Street St Leonards NSW 2065 T 02 9493 9500

## **NEWCASTLE**

Level 3 175 Scott Street Newcastle NSW 2300 T 02 4907 4800

## **BRISBANE**

Level 1 87 Wickham Terrace Spring Hill QLD 4000 T 07 3648 1200

## **CANBERRA**

Level 2 Suite 2.04 15 London Circuit Canberra City ACT 2601

## **ADELAIDE**

Level 4 74 Pirie Street Adelaide SA 5000 T 08 8232 2253

## **MELBOURNE**

Suite 8.03 Level 8 454 Collins Street Melbourne VIC 3000 T 03 9993 1900

## **PERTH**

Suite 9.02 Level 9 109 St Georges Terrace Perth WA 6000

## Canada

#### **TORONTO**

2345 Younge Street Suite 300 Toronto ON M4P 2E5

## **VANCOUVER**

60 W 6th Ave Suite 200 Vancouver BC V5Y 1K1



